

CLAY COUNTY, MINNESOTA LAND AUCTION

Opens: Wednesday, June 12 | 8AM

Closes: Wednesday, June 19 | 10AM CDT 2024

From Hawley, MN, east 3-1/2 miles on Hwy 10 to the NW corner to T1, south 1/2 mile to T2 & T3

Auctioneer's Note: This property includes three tracts of land near a local landmark, the Lee Lake Campground, east of Hawley, MN. Tract 1 adjoins highway 10. Tracts 2 & 3 are located across the road from one another. Tract 2 would make a fantastic building site for a new home. Tract 3 includes highly productive farmland.



Jane Jensen, John Radeck & Cathy Nelson, Owners

Contact Max Steffes at Steffes Group, 701.237.9173 or 701.212.2849, or visit SteffesGroup.com.

Steffes Group, Inc. | 2000 Main Avenue East, West Fargo, ND | 701.237.9173 | SteffesGroup.com

Scott Steffes MN81527; Max Steffes MN40222296. TERMS: 10% down upon signing purchase agreement with balance due at closing in 45 days. This is a 5% Buyer's Premium Auction.

The Terms and Conditions of Sale are set forth in the Buyer's Prospectus and the Earnest Money Receipt and Purchase Agreement (the "Purchase Agreement"). The information set forth is believed to be accurate. However, the owner of the properties and Steffes Group make no warranties or guaranties expressed or implied. Information contained in this document was collected from sources deemed to be reliable and is true and correct to the best of the writer's knowledge. Auctioneers and owners will not be held responsible for advertising discrepancies or inaccuracies

All announcements on auction day take precedence over previously advertised information.

Prospective buyers are advised to consult with an attorney of their choice with respect to the purchase of any real property including but not limited to, seeking legal advice from their own attorney regarding disclosures and disclaimers set forth below.



Steffes Group along with their employees are seller's agents and are licensed in the state where the property is located. We strongly recommend buyers secure buyer representation, at their expense, in all real estate transactions.

The sale of this property IS NOT contingent on the Buyer securing financing or any other Buyer contingencies.

THE AUCTION BEGINS ON WEDNESDAY, JUNE 12 AND WILL END AT 10AM WEDNESDAY, JUNE 19, 2024.

All bidders must register their name, address, and telephone number in order to receive a bidding number, or all bidders must register with SteffesGroup.com as an online bidder to participate in the auction sale online.

The successful bidder will be required to sign an Earnest Money Receipt and Purchase Agreement at the close of the real estate auction. A total deposit of 10% of the contract sale price will be required. Those funds will be placed in a Real Estate Trust Account as good faith money until closing.

Down payment is due on the day the bidding closes and signing of the contracts will take place through email and electronic document signatures. In the event the auction bidding closes after 3:00pm, the earnest money will be due the following business day.

The contract signing will take place at Steffes Group, 2000 Main Ave. E, West Fargo, ND 58078

If the winning bidder is unable to come to the Steffes office for signing of the contract, arrangements will be made to email or fax a copy of the contract for signature. The buyer would fax the signed copy back to 701.237.9173 or send a scanned copy by email.

Purchasers who are unable to close because of insufficient funds will be in default and the deposit money will be forfeited. Balance of the purchase price must be paid in full at closing on or before: Friday, August 2, 2024.

Closing will take place at Seller's closing attorney office, or a professional closing company agreeable to both buyer and seller.

Seller will provide up-to-date merchantable abstract(s) or (ii) an ALTA title insurance commitment ("Title Commitment") for issuance to Buyer of an ALTA Owner's Policy of Title Insurance ("Title Policy") in the amount of the purchase price. In the event Seller elects to furnish a Title Commitment, Seller shall pay for 50% of the cost of the premium for the Title Policy, and Buyer shall pay for 50% of the cost of the premium for the Title Policy.

Property will be conveyed by a Warranty Deed.

2024 Taxes: Paid by SELLER

Subsequent taxes and or special assessments, if any, to be paid by buyer. Real Estate Taxes are subject to reassessment under new owner.

Closing Agent Fee will be shared equally between Buyer and Seller.

The auction sale is for registered bidders and their guests. All bidding is open to the public and the property is offered for sale to qualified purchasers without regard to sex, race, color, religion, natural origin or handicap.

Please note the bidding will not close and property will not be sold until everyone has had the opportunity to make his or her highest and best hid

THE PROPERTY WILL BE SOLD AS IS WITH NO WARRANTIES EXPRESSED OR IMPLIED.

THE PROPERTY WILL BE SOLD UPON SELLER CONFIRMATION.

THIS IS A 5% BUYER'S PREMIUM AUCTION. FIVE PERCENT WILL BE ADDED TO THE FINAL BID TO ARRIVE AT THE CONTRACT SALE PRICE

PROPERTY SOLD WITHOUT WARRANTY

All dimensions and descriptions are approximations only based upon the best information available and are subject to possible variation. Sketches may not be drawn to scale and photographs may not depict the current condition of the property. Bidders should inspect the property and review all the pertinent documents and information available, as each bidder is responsible for evaluation of the property and shall not rely upon the Seller, Broker or Auctioneer, their Employees or Agents. The property will be sold AS IS and without any warranties or representations, expressed or implied.

SUCCESSFUL BIDDER

The successful bidder of the property shall be determined by competitive bidding. Should any dispute arise between bidders, the auctioneer shall have the right to make the final decision either to determine the successful bidder or to re-offer the property that is in dispute. The auction will be recorded and the auctioneer's records shall be conclusive in all respects.

SELLER'S PERFORMANCE

The Seller has agreed to the terms of the sale as published. However, the Broker and Auctioneer make no warranties or guarantees as to the Seller's performance.

AGENCY DISCLOSURE

Steffes Group, Inc. is representing the Seller.

POSSESSION

Possession will be at closing or completion of current crop harvest, whichever is later, unless otherwise agreed to in writing and agreeable by buyer and seller.

MINERAL RIGHTS

All mineral rights, if any, held by Seller will be transferred upon closing. However, the Seller does not warrant the amount or adequacy of the mineral rights.

ENVIRONMENTAL DISCLAIMER

The Seller, Broker and Auctioneers do not warrant with respect to the existence or nonexistence of any pollutants, contaminants or hazardous waste prohibited by federal, state or local law. Buyer is responsible for inspection of the property prior to purchase for conditions including but not limited to water quality, and environmental conditions that may affect the usability or value of the property. No warranties are made as to the existence or nonexistence of water wells on the property, or the condition of any well.

EASEMENTS AND SURVEY

This real estate is selling subject to any and all covenants, restrictions, encroachments and easements, any results that an accurate survey may show, as well as all applicable zoning laws.

BUYER DEFAULT

When using our online auction services, you are making a firm commitment to purchase said item(s) and are entering into a legal and binding contract. Bids may not be cancelled or retracted for any reason.

Non-paying bidders or fraudulent bidding will subject you to legal recourse and possible criminal charges including any fraud and/or interstate commerce violations.

INTERNET RISK

You acknowledge that the internet may be an unreliable and error-prone network. Steffes Group will not guarantee that bids placed online will always be transmitted to or received by the auctioneer in a timely fashion. You agree to hold Steffes Group, Inc. and its employees harmless for any interruptions in online bidding. At the sole discretion of the Company, the auction may be suspended, postponed, or cancelled if internet service is unstable or disrupts the online portion of any event that is simulcast as an Internet Auction.

Further, the auctioneer has the sole discretion to accept or refuse any bid. Steffes Group retains the right, at our sole discretion, to add, delete, or change some or all of our online services and the terms and conditions governing their online auctions at any time without notice.

BIDDING PROCEDURE

As a buyer you have two objectives to accomplish:

- 1. Purchasing the property.
- 2. Purchasing the property at a price you can afford.

How is this accomplished?

- 1. Estimate comparative value.
- 2. Experienced buyers always decide what to pay before the bidding begins.
- Inspect the property carefully.
- 4. Compare with other properties available in the area.
- 5. Check the selling price of previously sold properties.

- 6. Discuss your buying plans with a lender. Have your financing arrangements made in advance.
- 7. This sale is not subject to financing.

AVOID OVER OR UNDER BIDDING

- · Always bid on a property toward a price
- Establish that price before the bidding begins. By doing this you will avoid getting caught up in the auction excitement and pay a price that is too high for the market or one that you cannot afford. It will also make you confident to bid to your established fair market value. Many bidders who do not plan ahead end up with regrets after the auction because they were too nervous or uncertain about their judgment to bid.

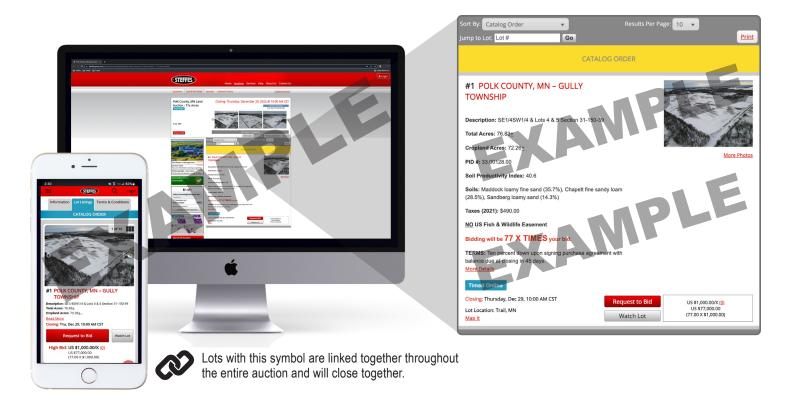
THE BIDDING STRATEGY

- · Research and know the value of the property.
- Have your financing arranged before the auction.
- Establish your highest and best bid before the bidding begins.
- Make your bids promptly to force other bidders up or out without delay.

Timed Online Bidding Process

Please note the bidding will not close until there has been no bidding activity for a period of 4 minutes. This is accomplished through the bid extension feature of our website. Bids placed within the last 4 minutes of the auction will extend the auction an additional 4 minutes. Bid extensions continue and the auction does not end until there are no bids for 4 minutes. Our goal is to realize the highest return to the seller, and satisfy all interested parties.

This is an AUCTION! To the Highest Bidder. The bidding will not close and property will not be sold until everyone has had the opportunity to make their highest and best bid. PLEASE NOTE THIS IS A SAMPLE FOR THE TIMED ONLINE BIDDING PLATFORM AND DOES NOT REPRESENT THIS AUCTION SALE!



JUNE 2024

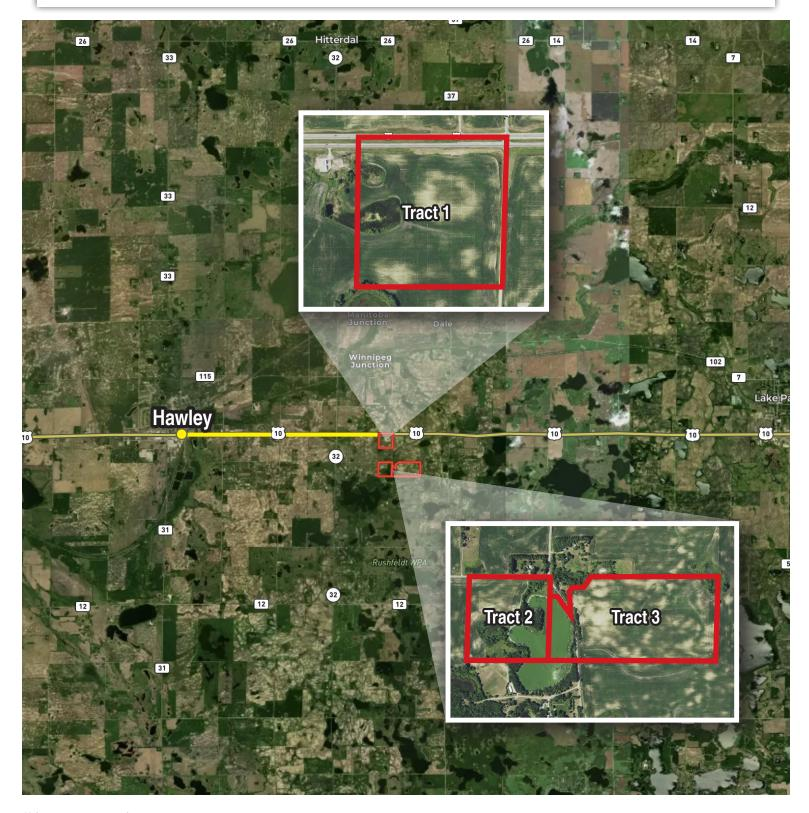
S	M	Т	W	TH	F	S
						1
2	3	4	5 OPENS	6	7	8
9	10	11	12 CLOSES	13	14	15
16	17	18	19	20	21	22
²³ / ₃₀	24	25	26	27	28	29

CLAY COUNTY, MN - EGLON TOWNSHIP

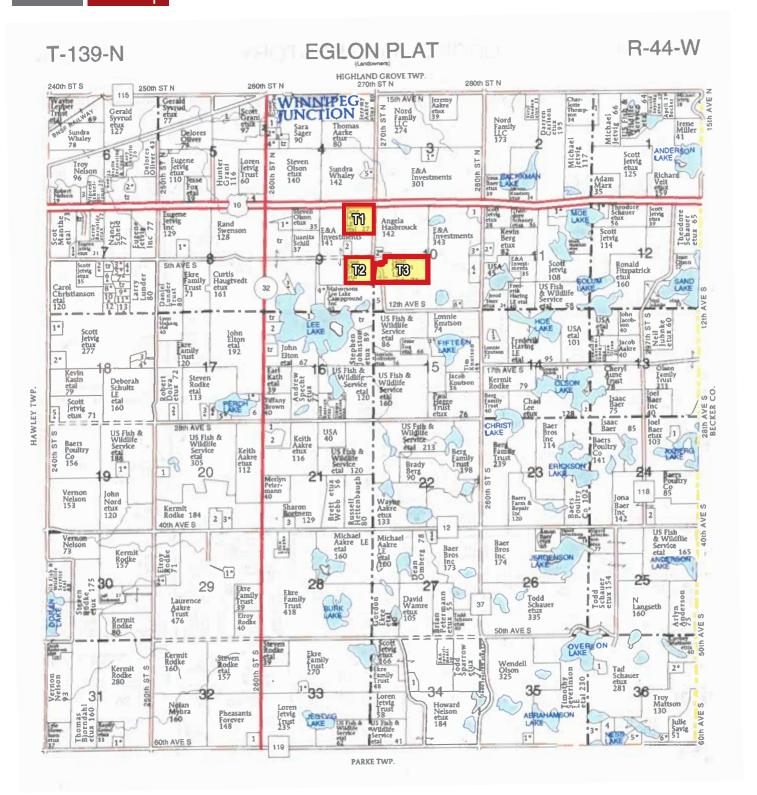
Land Located: From Hawley, MN, east 3-1/2 miles on Hwy 10 to the NW corner to T1, south 1/2 mile to T2 & T3

Description: NE1/4NE1/4 & Lot 6 Less 2.79 AC Hwy. Section 9-139-44 & N1/2SW1/4 Less Farmstead Section 10-139-44

Total Acres: 133.26±
To Be Sold in 3 Tracts!



*Lines are approximate



Description: NE1/4NE1/4 Less Hwy. Section 9-139-44 (Subject to Survey)

Total Acres: 35.02± Surveyed Acres

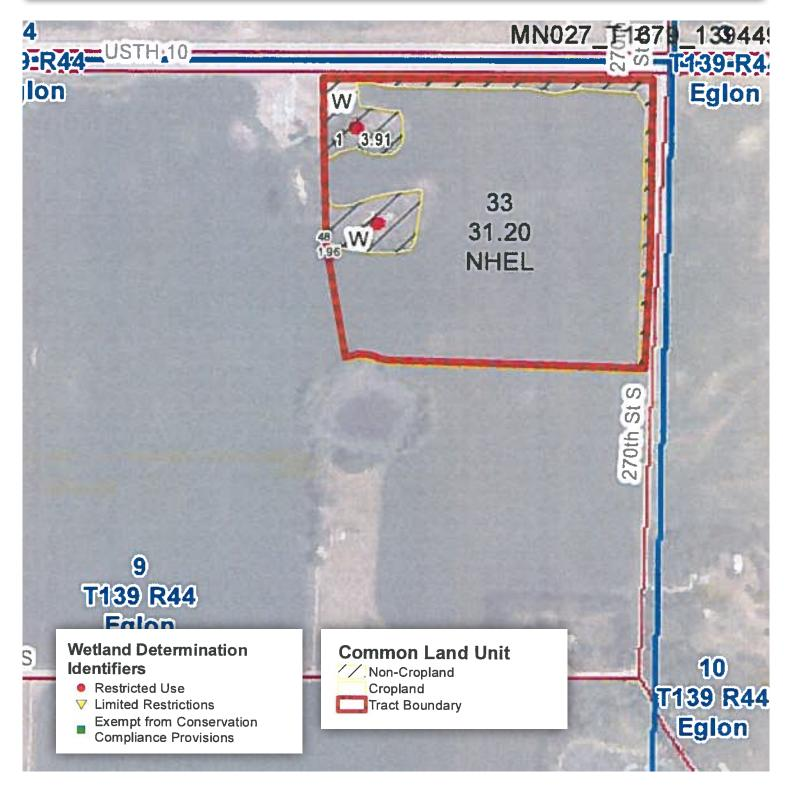
Cropland Acres: 31.20± (cropland acres exceed total acres)

PID #: 04-009-1100

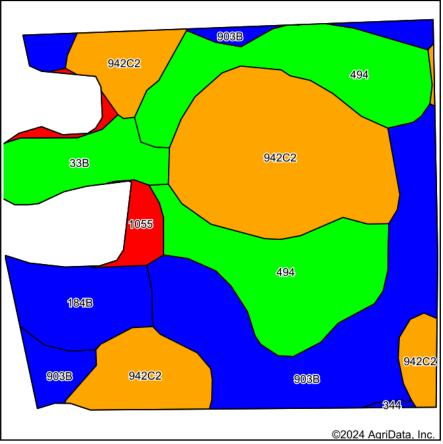
Soil Productivity Index: 84.9

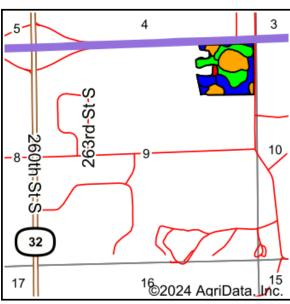
Soils: Langhei-Barnes complex (32.8%), Hokans-Buse complex (25.8%), Barnen loam (25.2%)

Taxes (2024): \$1,610.00 (includes T2)
NO US Fish & Wildlife Easement









Soils data provided by USDA and NRCS.

Area Sy	ymbol: MN027, Soil Area Version: 20					
Code	Soil Description	Acres	Percent of field	PI Legend	Non-Irr Class *c	Productivity Index
942C2	Langhei-Barnes, moderately eroded, complex, 6 to 12 percent slopes	10.97	32.8%		IVe	74
903B	Hokans-Buse complex, 2 to 6 percent slopes	8.61	25.8%		lle	89
494	Darnen loam, 1 to 6 percent slopes	8.42	25.2%		lle	99
184B	Balaton-Hamerly complex, 1 to 4 percent slopes	2.34	7.0%		lls	89
33B	Hokans-Svea complex, 1 to 4 percent slopes	2.13	6.4%		lle	96
1055	Quam, Cathro, and Urness soils, frequently ponded, 0 to 1 percent slopes	0.87	2.6%		VIIIw	5
344	Quam silty clay loam, occasionally ponded, 0 to 1 percent slopes	0.06	0.2%		IIIw	88
	1	ted Average	2.81	84.9		

^{*}c: Using Capabilities Class Dominant Condition Aggregation Method

Tract Number : 1679

 Description
 : NENE 9 EGLON

 FSA Physical Location
 : MINNESOTA/CLAY

 ANSI Physical Location
 : MINNESOTA/CLAY

BIA Unit Range Number :

HEL Status : NHEL: No agricultural commodity planted on undetermined fields

Wetland Status : Tract contains a wetland or farmed wetland

WL Violations : None

Owners : JANE A JENSEN

Other Producers :

Recon ID : None

Farm Land	Cropland	DCP Cropland	WBP	EWP	WRP	GRP	Sugarcane
37.07	31.20	31.20	0.00	0.00	0.00	0.00	0.0
State Conservation	Other Conservation	Effective DCP Cropland	Double Cropped	CRP	MPL	DCP Ag. Rel Activity	SOD
0.00	0.00	31.20	0.00	0.00	0.00	0.00	0.00

DCP Crop Data						
Crop Name	Base Acres	CCC-505 CRP Reduction Acres	PLC Yield			
Wheat	2.84	0.00	47			
Corn	10.54	0.00	135			
Soybeans	14.79	0.00	34			

TOTAL 28.17 0.00



Description: Lot 6 Section 9-139-44 (Subject to Survey)

Total Acres: 30.42± Surveyed Acres

Cropland Acres: 18.84± PID #: 04-009-1100

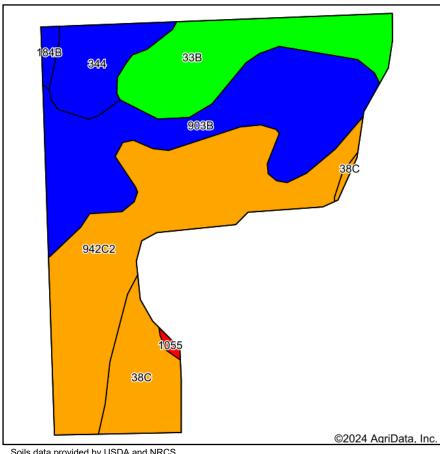
Soil Productivity Index: 83.2

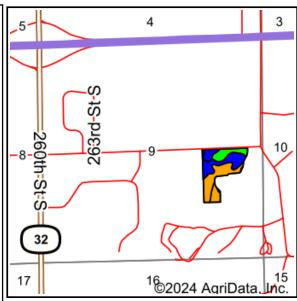
Soils: Langhei-Barnes complex (34.5%), Hokans-Buse complex (29.4%), Hokans-Svea complex (17.3%)

Taxes (2024): \$1,610 (includes T1)
NO US Fish & Wildlife Easement









Soils data provided by USDA and NRCS.

Area Sy	mbol: MN027, Soil Area Version: 20					
Code	Soil Description	Acres	Percent of field	PI Legend	Non-Irr Class *c	Productivity Index
942C2	Langhei-Barnes, moderately eroded, complex, 6 to 12 percent slopes	6.50	34.5%		IVe	74
903B	Hokans-Buse complex, 2 to 6 percent slopes	5.53	29.4%		lle	89
33B	Hokans-Svea complex, 1 to 4 percent slopes	3.26	17.3%		lle	96
38C	Waukon loam, 6 to 12 percent slopes	1.81	9.6%		Ille	74
344	Quam silty clay loam, occasionally ponded, 0 to 1 percent slopes	1.50	8.0%		Illw	88
184B	Balaton-Hamerly complex, 1 to 4 percent slopes	0.18	1.0%		lls	89
1055	Quam, Cathro, and Urness soils, frequently ponded, 0 to 1 percent slopes	0.06	0.3%		VIIIw	5
Weighted Averag						83.2

^{*}c: Using Capabilities Class Dominant Condition Aggregation Method

CLAY COUNTY AUDITOR-TREASURER
3510 12TH AVE SOUTH
P.O. BOX 280
MOORHEAD, MN 56561-0280
218-299-5011 - www.claycountymn.gov

Bill #: 1120902

Owner Name: JENSEN JANE A

Property ID Number: 04.009.1100

Property Description: Acres: 66.4600 NE1/4NE1/4 & LOT 6 LESS 2.79A. HWY. 9-139-44 Section 09 Township 139 Range 044

Property 26983 5 AVE S Address: HAWLEY, MN 56549

2	2024 Property Tax Statement							
	VALUES AND CLASSIFICATION							
	Taxes Payable Year:	2023	2024					
	Estimated Market Value:	200,100	212,400					
	Homestead Exclusion:	0	0					
Step	Taxable Market Value:	200,100	212,400					
1	New Improvements / Expired Exclusions:							
	Property Classification:	Ag Non-Hstd NH Rur Vac Land	Ag Non-Hstd NH Rur Vac Land					
		Sent in March 2023						
Step	PRO	POSED TAX						
-	•	1,614.00						
2								
	PROPERTY TAX STATEMENT							
Step	First half taxes due 05/15/20	24:	805.00					
3	Second half taxes due 11/15	/2024:	805.00					
•	Total Taxes Due in 2024:		805.00 1,610.00					
	▲ You ma	y be eligible for one or e	von two refunds to					

\$\$\$ REFUNDS?

You may be eligible for one or even two refunds to reduce your property tax. Read the back of this statement to find out how to apply

	• • •		~PP-3
Taxes Payable Year 1. Use this amount on Form M1PR to see if you File by August 15. If this box is checked, you 2. Use these amounts on Form M1PR to see if you	owe delinquent taxes and are not eligible.	2023	2024 0.00
•	you are engine for a special retaria.	0.00	
Property Tax and Credits 3. Property taxes before credits		2,214.94	2,173.64
4. Credits that reduce property taxes:	A. Agricultural Market Value Credits	616.94	563.64
4. Oreans that reduce property taxes.	B. Other Credits	0.00	0.00
5. Property taxes after credits	B. Other Greats	1,598.00	1,610.00
Property Tax by Jurisdiction		·	·
6. County COUNTY		1,005.51	965.87
7. City or Town TOWN OF EGLON		141.01	136.67
8. State General Tax		0.00	0.00
9. School District SCHOOL DISTRICT 150	A. School District Other	160.14	230.08
	B. School District Voter Approved	256.50	234.69
10. Special Taxing Districts	A. Special Taxing Districts	34.84	42.69
	B. TIF	0.00	0.00
Non-school voter approved referenda levies		0.00	0.00
Total property tax before special assessment	nts	1,598.00	1,610.00
Special Assessments on Your Property			
13. Special assessments Int: 0.00 Princip	al: 0.00	0.00	0.00
14. YOUR TOTAL PROPERTY TAX AND SPEC	CIAL ASSESSMENTS	1,598.00	1,610.00
Please mail payment or pay online	FIRST HALF DUE SECOND HALF DUE	MAY 15 NOV 15	805.00 805.00

NOV 15 SECOND HALF DUE 805.00 Description: N1/2SW1/4 Less Surveyed Farmstead Section 10-139-44

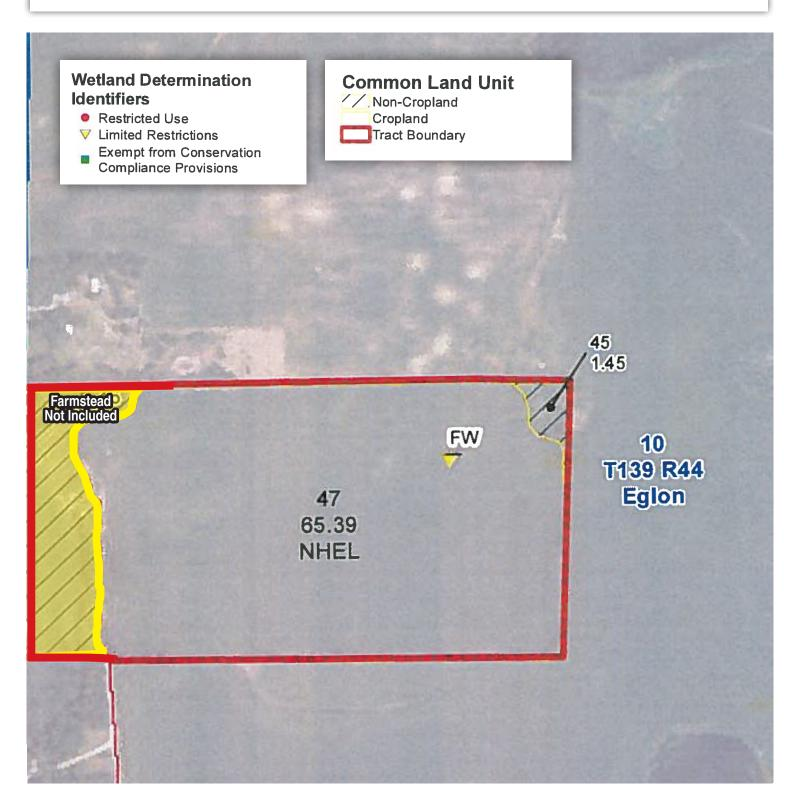
Total Acres: 67.82± Cropland Acres: 65.39± PID #: 04-010-3500

Soil Productivity Index: 72.9

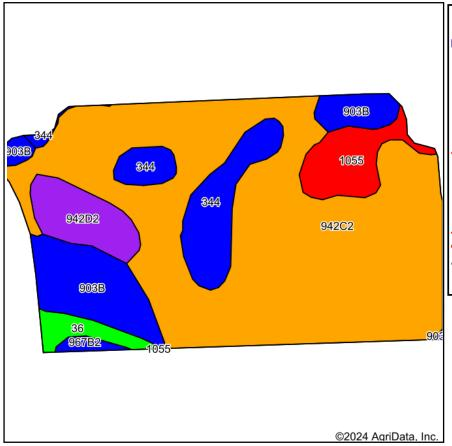
Soils: Langhei-Barnes complex (64.7%), Hokans-Buse complex (11.7%), Quam silty clay loam (9.3%)

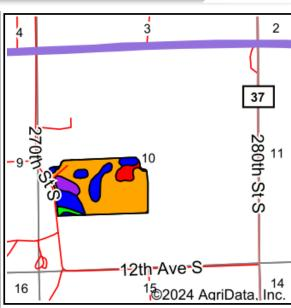
Taxes (2024): \$2,310.00

NO US Fish & Wildlife Easement









Soils data provided by USDA and NRCS.

Area Sy	Area Symbol: MN027, Soil Area Version: 20					
Code	Soil Description	Acres	Percent of field	PI Legend	Non-Irr Class *c	Productivity Index
942C2	Langhei-Barnes, moderately eroded, complex, 6 to 12 percent slopes	42.33	64.7%		IVe	74
903B	Hokans-Buse complex, 2 to 6 percent slopes	7.64	11.7%		lle	89
344	Quam silty clay loam, occasionally ponded, 0 to 1 percent slopes	6.05	9.3%		Illw	88
942D2	Langhei-Barnes, moderately eroded, complex, 12 to 20 percent slopes	3.69	5.6%		IVe	60
1055	Quam, Cathro, and Urness soils, frequently ponded, 0 to 1 percent slopes	3.67	5.6%		VIIIw	5
36	Lakepark-Parnell, occasionally ponded, complex, 0 to 2 percent slopes	1.51	2.3%		llw	92
967B2	Waukon-Langhei complex, 2 to 6 percent slopes	0.50	0.8%		lle	85
Weighted Average						72.9

^{*}c: Using Capabilities Class Dominant Condition Aggregation Method

LORI J. JOHNSON
CLAY COUNTY AUDITOR-TREASURER
3510 12TH AVE SOUTH
P.O. BOX 280
MOORHEAD, MN 56561-0280
218-299-5011 - www.claycountymn.gov

Bill #: 1120667

Owner Name: JENSEN JANE A

Property ID Number: 04.010.3500

Property Description: Acres: 71.0000 FR. N1/2SW1/4 10-139-44 Section 10 Township 139 Range 044

Property 528 270 ST S Address: HAWLEY, MN 56549

2024 Property Tax Statement								
	VALUES AND CLASSIFICATION							
	Taxes Payable Year:	2023	2024					
	Estimated Market Value:	271,100	286,400					
	Homestead Exclusion:	0	0					
Step	Taxable Market Value:	271,100	286,400					
1	New Improvements /							
	Expired Exclusions:	A N. 11.11	A N					
	Property Classification:	Ag Non-Hstd	Ag Non-Hstd					
		Sent in March 2023						
Cton	PROP	OSED TAX						
Step	2,	270.00						
2								
	PROPERTY TAX STATEMENT							
Step	First half taxes due 05/15/2024	4:	1,155.00					
3	Second half taxes due 11/15/2	.024:	1,155.00					
3	Total Taxes Due in 2024:		2,310.00					
You may be eligible for one or even two refunds to								

\$\$\$ REFUNDS?

reduce your property tax. Read the back of this statement to find out how to apply

	THE ONDO:	statement to find out how to	apply
Taxes Payable Year		2023	2024
1. Use this amount on Form M1PR to see if y	ou are eligible for a property tax refund. ou owe delinquent taxes and are not eligible.		0.00
2. Use these amounts on Form M1PR to see		0.00	
Property Tax and Credits			
3. Property taxes before credits		3,034.07	2,962.38
4. Credits that reduce property taxes:	A. Agricultural Market Value Credits	763.07	697.38
	B. Other Credits	0.00	0.00
5. Property taxes after credits		2,271.00	2,265.00
Property Tax by Jurisdiction			
6. County COUNTY		1,363.13	1,301.07
7. City or Town TOWN OF EGLON		191.05	184.26
8. State General Tax		0.00	0.00
School District SCHOOL DISTRICT 150	A. School District Other	251.50	344.80
40. On a del Tardo o District	B. School District Voter Approved	418.12	377.30
10. Special Taxing Districts	A. Special Taxing Districts B. TIF	47.20 0.00	57.57 0.00
11. Non-school voter approved referenda levi	—· · · · ·	0.00	0.00
12. Total property tax before special assessm		2,271.00	2,265.00
'''	enis	2,271.00	2,203.00
Special Assessments on Your Property 13. Special assessments Int: 0.00 Prince	cipal: 45.00	45.00	45.00
SW-2024	45.00	45.00	43.00
44 YOUR TOTAL PROPERTY TAY AND OR	FOLAL ACCESSMENTS	0.040.00	0.040.00
14. YOUR TOTAL PROPERTY TAX AND SP	ECIAL ASSESSMENTS	2,316.00	2,310.00
Please mail payment or pay online	FIRST HALF DUE	MAY 15	1,155.00
Land and Land and the A	SECOND HALF DUE	NOV 15	1.155.00

SECOND HALF DUE NOV 15 1,155.00 Tract Number : 1680

Description : NESE 9;NSW 10 EGLON

FSA Physical Location : MINNESOTA/CLAY

ANSI Physical Location : MINNESOTA/CLAY

BIA Unit Range Number

HEL Status : NHEL: No agricultural commodity planted on undetermined fields

Wetland Status : Tract contains a wetland or farmed wetland

WL Violations : None

Owners : JANE A JENSEN

Other Producers :

Recon ID : None

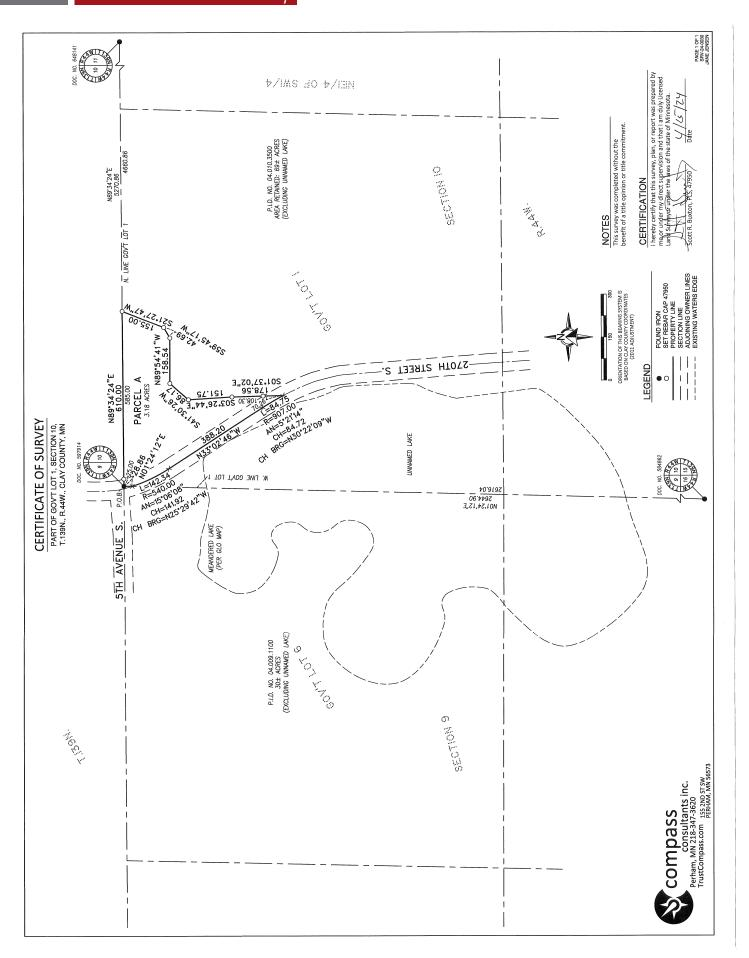
Tract Land Data							
Farm Land	Cropland	DCP Cropland	WBP	EWP	WRP	GRP	Sugarcane
117.30	84.23	84.23	0.00	0.00	0.00	0.00	0.0
State Conservation	Other Conservation	Effective DCP Cropland	Double Cropped	CRP	MPL	DCP Ag. Rel Activity	SOD
0.00	0.00	84.23	0.00	0.00	0.00	0.00	0.00

DCP Crop Data							
Crop Name	Base Acres	CCC-505 CRP Reduction Acres	PLC Yield				
Wheat	7.64	0.00	47				
Corn	28.42	0.00	135				

Soybeans	39.90	0.00	34

TOTAL 75.96 0.00





PAGE 1 OF 1 SRV-24-0053 STEFFES GROUP

19

SteffesGroup.com

Earnest Money Receipt & Purchase Agreement

	Date:		nte:			
Re	ceived of					
	nose address is					
	#Phone #		in the form of	as earnest money		
ano	d in part payment of the purchase of real estate sold by A	action and described as follows:				
Thi	is property the undersigned has this day sold to the BUYE	EP for the sum of		•		
	rnest money hereinafter receipted for					
	lance to be paid as follows. In Cash at Closing					
	Said deposit to be placed in the Steffes Group, Inc. Trust Account until closing, BUYERS default, or otherwise as agreed in writing by BUYER and SELLER. By this deposit SUYER acknowledges purchase of the real estate subject to Terms and Conditions of this contract, subject to the Terms and Conditions of the Buyer's Prospectus, and agrees to close as provided herein and therein. BUYER acknowledges and agrees that the amount of deposit is reasonable; that the parties have endeavored to fix a deposit approximating SELLER'S damages upon BUYERS breach; that SELLER'S actual damages upon BUYER'S breach may be difficult or impossible to ascertain; that failure to close as provided in the above referenced documents will result in forfeiture of the deposit as liquidated damages; and that such forfeiture is a remedy in addition to SELLER'S other remedies.					
2.	Prior to closing, SELLER at SELLER'S expense and election shall furnish to Buyer either (i) an abstract of title updated to a current date, or (ii) an ALTA title insurance commitment ("Title Commitment") for issuance to Buyer of an ALTA Owner's Policy of Title Insurance ("Title Policy") in the amount of the purchase price. In the event Seller elects to furnish a Title Commitment, Seller shall pay for 50% of the cost of the premium for the Title Policy, and Buyer shall pay for 50% of the cost of the premiun for the Title Policy (and Buyer shall pay for 100% of the costs of any endorsements requested by Buyer, any costs related to extended coverage, and the costs of any ender's policy and endorsements). Zoning ordinances, building and use restrictions, reservations in federal and state patents and deeds, existing tenancies, easements and public roads shall not be deemed objectionable encumbrances or title defects.					
3.	If the SELLER'S title is not insurable or free of defects and cannot be made so within sixty (60) days after notice containing a written statement of defects is delivered to SELLER, then said earnest money shall be refunded and all rights of the BUYER terminated, except that BUYER may waive defects and elect to purchase. However, if sais sale is approved by the SELLER and the SELLER'S title is marketable and the buyer for any reason fails, neglects, or refuses to complete purchase, and to make payment promptly as above set forth, then the SELLER shall be paid the earnest money so held in escrow as liquidated damages for such failure to consummate the purchase. Payment shall not constitute an election of remedies or prejudice SELLER'S rights to pursue any and all other remedies against BUYER, included, but not limited to specific performance. Time is of the essence for all covenants and conditions in this entire agreement.					
4.	Neither the SELLER nor SELLER'S AGENT make any rep shall be assessed against the property subsequent to the		r concerning the amount of real estate taxes	or special assessments, which		
5.	Minnesota Taxes: SELLER agrees to pay	of the real state taxes	d installment of special assessments due and and installments and special assessments of Non-Homestead. SE	due and payable in		
	State Deed Tax.	are nomestead,	Non-nonestead. Of	ELER agrees to pay the minimosott		
6.	North Dakota Taxes:					
	South Dakota Taxes:					
В.	The property is to be conveyed by reservations and restrictions of record.	_ deed, free and clear of all encum	brances except special assessments, existin	g tenancies, easements,		
9.	Closing of the sale is to be on or before			Possession will be at		
10	closing. This property is sold AS IS WHEDE IS WITH ALL FAULT.	'S BLIVED is responsible for inspec	tion of the property prior to purchase for co	nditions including but not limited		
10.	This property is sold AS IS, WHERE IS, WITH ALL FAULTS. BUYER is responsible for inspection of the property prior to purchase for conditions including but not limited to water quality, seepage, septic and sewer operation and condition, radon gas, asbestos, presence of lead based paint, and any and all structural or environmental conditions that may affect the usability or value of the property.					
11.	The contract, together with the Terms and Conditions of representations, agreements, or understanding not set for conflict with or are inconsistent with the Buyer's Prospec	orth herein, whether made by agent	or party hereto. This contract shall control v			
12.	Other conditions: Subject to easements, reservations an agent DO NOT MAKE ANY REPRESENTATIONS OR ANY					
13.	. Any other conditions:					
14.	. Steffes Group, Inc. stipulates they represent the SELLER	in this transaction.				
			0.11			
Bu	yer:		Seller:			
			Seller's Printed Name & Address:			
Ste	effes Group, Inc.		T Hallow Flaming			
			-			



SteffesGroup.com | 701.237.9173 | 2000 Main Avenue East, West Fargo, ND 58078