

# GRIGGS COUNTY, NORTH DAKOTA LAND AUCTION

Opens: Wednesday, May 1 | 8AM

Closes: Monday, May 6 | 10AM CDT 2024



From Walum, ND, east 2 miles on Co. Rd. 28/10th St. SE

Please Note: This auction is offered in conjunction with the Nadine M. Nelson Family Trust Auto Salvage Auction.

Auctioneer's Note: This land auction includes close to 100 acres of mixed-use land 2 miles off the highway east of Walum, ND. The BUYER will be given immediate possession on the tillable ground the day of the auction sale. This property would make a nice addition to any farm or livestock operation in the area!





Roy & Karen Simmons & Nadine M. Nelson Family Trust; Todd Kankelfritz, Trustee

Contact Max Steffes at Steffes Group, 701.237.9173 or 701.212.2849; Brad Olstad, 701.238.0240 or visit SteffesGroup.com.

The Terms and Conditions of Sale are set forth in the Buyer's Prospectus and the Earnest Money Receipt and Purchase Agreement (the "Purchase Agreement"). The information set forth is believed to be accurate. However, the owner of the properties and Steffes Group make no warranties or guaranties expressed or implied. Information contained in this document was collected from sources deemed to be reliable and is true and correct to the best of the writer's knowledge. Auctioneers and owners will not be held responsible for advertising discrepancies or inaccuracies

#### All announcements on auction day take precedence over previously advertised information.

Prospective buyers are advised to consult with an attorney of their choice with respect to the purchase of any real property including but not limited to, seeking legal advice from their own attorney regarding disclosures and disclaimers set forth below.



Steffes Group along with their employees are seller's agents and are licensed in the state where the property is located. We strongly recommend buyers secure buyer representation, at their expense, in all real estate transactions.

The sale of this property IS NOT contingent on the Buyer securing financing or any other Buyer contingencies.

## THE AUCTION BEGINS ON WEDNESDAY, MAY 1 AND WILL END AT 10:00AM MONDAY, MAY 6, 2024.

All bidders must register their name, address, and telephone number in order to receive a bidding number, or all bidders must register with SteffesGroup.com as an online bidder to participate in the auction sale online.

The successful bidder will be required to sign an Earnest Money Receipt and Purchase Agreement at the close of the real estate auction. A total deposit of 10% of the contract sale price will be required. Those funds will be placed in a Real Estate Trust Account as good faith money until closing.

Down payment is due on the day the bidding closes and signing of the contracts will take place through email and electronic document signatures. In the event the auction bidding closes after 3:00pm, the earnest money will be due the following business day.

The contract signing will take place at Steffes Group, 2000 Main Ave. E, West Fargo, ND 58078

If the winning bidder is unable to come to the Steffes office for signing of the contract, arrangements will be made to email or fax a copy of the contract for signature. The buyer would fax the signed copy back to 701.237.9173 or send a scanned copy by email.

Purchasers who are unable to close because of insufficient funds will be in default and the deposit money will be forfeited. Balance of the purchase price must be paid in full at closing on or before: Thursday, June 20, 2024.

Closing will take place at Seller's closing attorney office, or a professional closing company agreeable to both buyer and seller.

Seller will provide up-to-date merchantable abstract(s) or (ii) an ALTA title insurance commitment ("Title Commitment") for issuance to Buyer of an ALTA Owner's Policy of Title Insurance ("Title Policy") in the amount of the purchase price. In the event Seller elects to furnish a Title Commitment, Seller shall pay for 50% of the cost of the premium for the Title Policy, and Buyer shall pay for 50% of the cost of the premium for the Title Policy.

Property will be conveyed by a **Warranty** / **Trustee Deed.** 

#### 2024 Taxes: Paid by BUYER

Subsequent taxes and or special assessments, if any, to be paid by buyer. Real Estate Taxes are subject to reassessment under new owner.

Closing Agent Fee will be shared equally

between Buyer and Seller.

The auction sale is for registered bidders and their guests. All bidding is open to the public and the property is offered for sale to qualified purchasers without regard to sex, race, color, religion, natural origin or handicap.

Please note the bidding will not close and property will not be sold until everyone has had the opportunity to make his or her highest and best bid.

THE PROPERTY WILL BE SOLD AS IS WITH NO WARRANTIES EXPRESSED OR IMPLIED.

THE PROPERTY WILL BE SOLD UPON SELLER CONFIRMATION.

### PROPERTY SOLD WITHOUT WARRANTY

All dimensions and descriptions are approximations only based upon the best information available and are subject to possible variation. Sketches may not be drawn to scale and photographs may not depict the current condition of the property. Bidders should inspect the property and review all the pertinent documents and information available, as each bidder is responsible for evaluation of the property and shall not rely upon the Seller, Broker or Auctioneer, their Employees or Agents. The property will be sold AS IS and without any warranties or representations, expressed or implied.

#### SUCCESSFUL BIDDER

The successful bidder of the property shall be determined by competitive bidding. Should any dispute arise between bidders, the auctioneer shall have the right to make the final decision either to determine the successful bidder or to re-offer the property that is in dispute. The auction will be recorded and the auctioneer's records shall be conclusive in all respects.

#### **SELLER'S PERFORMANCE**

The Seller has agreed to the terms of the sale as published. However, the Broker and Auctioneer make no warranties or guarantees as to the Seller's performance.

#### **AGENCY DISCLOSURE**

Steffes Group, Inc. is representing the Seller.

#### **POSSESSION**

Full possession will be at closing or completion of current crop harvest, whichever is later, unless otherwise agreed to in writing and agreeable by buyer and seller. Buyer shall receive immediate possession on tillable land.

#### **MINERAL RIGHTS**

All mineral rights, if any, held by Seller will be transferred upon closing. However, the Seller does not warrant the amount or adequacy of the mineral rights.

#### **ENVIRONMENTAL DISCLAIMER**

The Seller, Broker and Auctioneers do not warrant with respect to the existence or nonexistence of any pollutants, contaminants or hazardous waste

prohibited by federal, state or local law. Buyer is responsible for inspection of the property prior to purchase for conditions including but not limited to water quality, and environmental conditions that may affect the usability or value of the property. No warranties are made as to the existence or nonexistence of water wells on the property, or the condition of any well.

#### **EASEMENTS AND SURVEY**

This real estate is selling subject to any and all covenants, restrictions, encroachments and easements, any results that an accurate survey may show, as well as all applicable zoning laws.

#### **BUYER DEFAULT**

When using our online auction services, you are making a firm commitment to purchase said item(s) and are entering into a legal and binding contract. Bids may not be cancelled or retracted for any reason.

Non-paying bidders or fraudulent bidding will subject you to legal recourse and possible criminal charges including any fraud and/or interstate commerce violations.

#### INTERNET RISK

You acknowledge that the internet may be an unreliable and error-prone network. Steffes Group will not guarantee that bids placed online will always be transmitted to or received by the auctioneer in a timely fashion. You agree to hold Steffes Group, Inc. and its employees harmless for any interruptions in online bidding. At the sole discretion of the Company, the auction may be suspended, postponed, or cancelled if internet service is unstable or disrupts the online portion of any event that is simulcast as an Internet

Further, the auctioneer has the sole discretion to accept or refuse any bid. Steffes Group retains the right, at our sole discretion, to add, delete, or change some or all of our online services and the terms and conditions governing their online auctions at any time without notice.

#### **BIDDING PROCEDURE**

As a buyer you have two objectives to accomplish:

- 1. Purchasing the property.
- 2. Purchasing the property at a price you can afford.

How is this accomplished?

- 1. Estimate comparative value.
- Experienced buyers always decide what to pay before the bidding begins.
- Inspect the property carefully.
- 4. Compare with other properties available in the area.
- 5. Check the selling price of previously sold properties.
- 6. Discuss your buying plans with a lender. Have your financing arrangements made in advance.
- 7. This sale is not subject to financing.

#### **AVOID OVER OR UNDER BIDDING**

- · Always bid on a property toward a price.
- Establish that price before the bidding begins. By doing this you will avoid getting caught up in the auction excitement and pay a price that is too high for the market or one that you cannot afford. It will also make you confident to bid to your established fair market value. Many bidders who do not plan ahead end up with regrets after the auction because they were too nervous or uncertain about their judgment to bid.

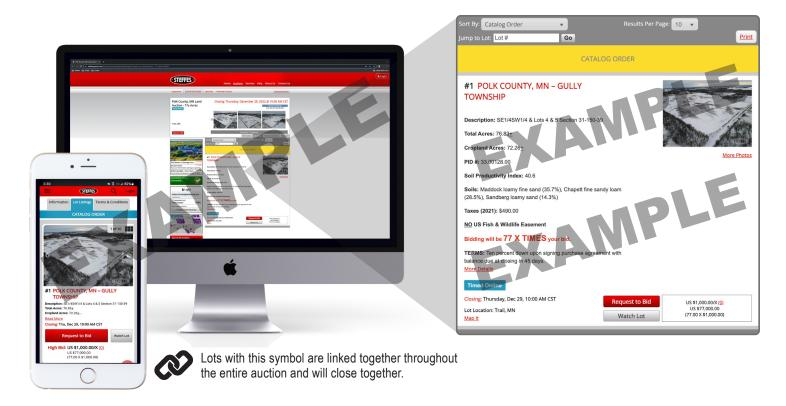
#### THE BIDDING STRATEGY

- Research and know the value of the property.
- Have your financing arranged before the auction.
- Establish your highest and best bid before the bidding begins.
- Make your bids promptly to force other bidders up or out without delay.

## Timed Online Bidding Process

Please note the bidding will not close until there has been no bidding activity for a period of 4 minutes. This is accomplished through the bid extension feature of our website. Bids placed within the last 4 minutes of the auction will extend the auction an additional 4 minutes. Bid extensions continue and the auction does not end until there are no bids for 4 minutes. Our goal is to realize the highest return to the seller, and satisfy all interested parties.

This is an AUCTION! To the Highest Bidder. The bidding will not close and property will not be sold until everyone has had the opportunity to make their highest and best bid. PLEASE NOTE THIS IS A SAMPLE FOR THE TIMED ONLINE BIDDING PLATFORM AND DOES NOT REPRESENT THIS AUCTION SALE!



## **MAY 2024**

S	M	Т	<b>W</b> OPENS	TH	F	S
	CLOSES		1	2	3	4
5	6	7	8	9	10	11
12	13	14	15	16	17	18
19	20	21	22	23	24	25
26	27	28	29	30	31	

#### **GRIGGS COUNTY, ND - GREENFIELD TOWNSHIP**

Land Located: From Walum, ND, east 2 miles on Co. Rd. 28/10th St. SE

Description: W1/2NW1/4 Section 27-144-59 & 19.26+ Acres in E1/2E1/2NE1/4 & .10 Acre in NE1/4 of SE1/4 Section 28-144-59

Total Acres: 99.36± Cropland Acres: 44.48± Pasture Acres: 54.88±

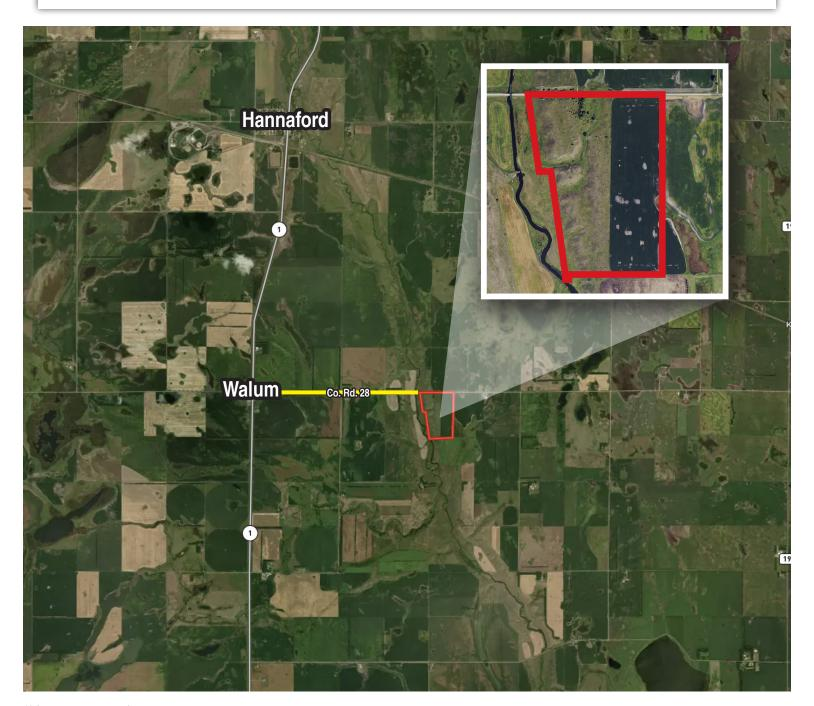
PID #'s: 06-0000-01057-000 & 06-0000-01064-000

Soil Productivity Index (Cropland): 82.3

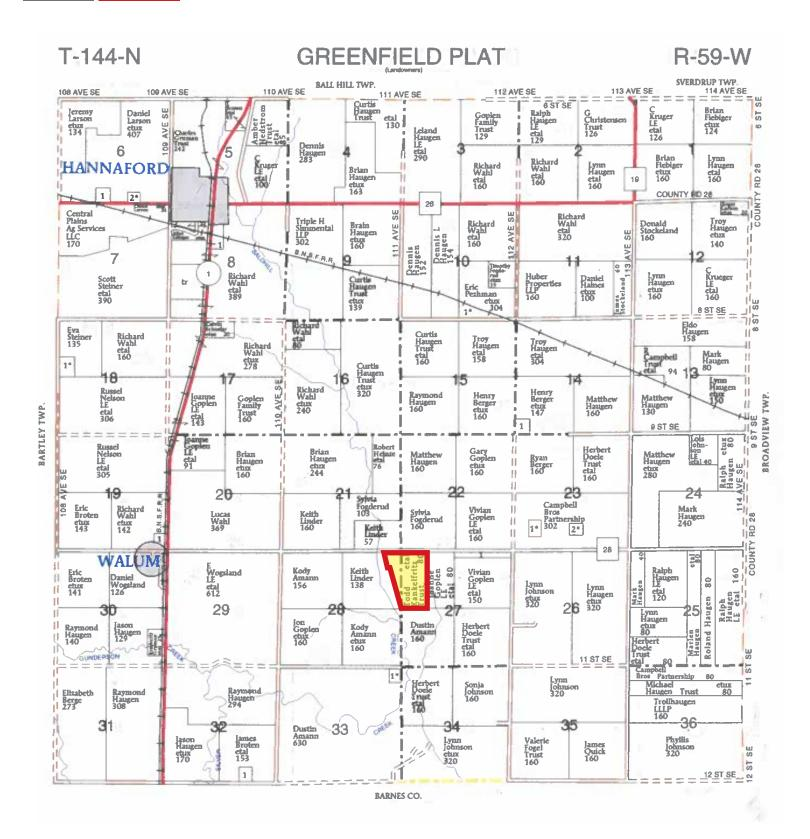
Soils: Barnes-Svea loams (90.1%), Hamerly-Wyard loams (6.9%)

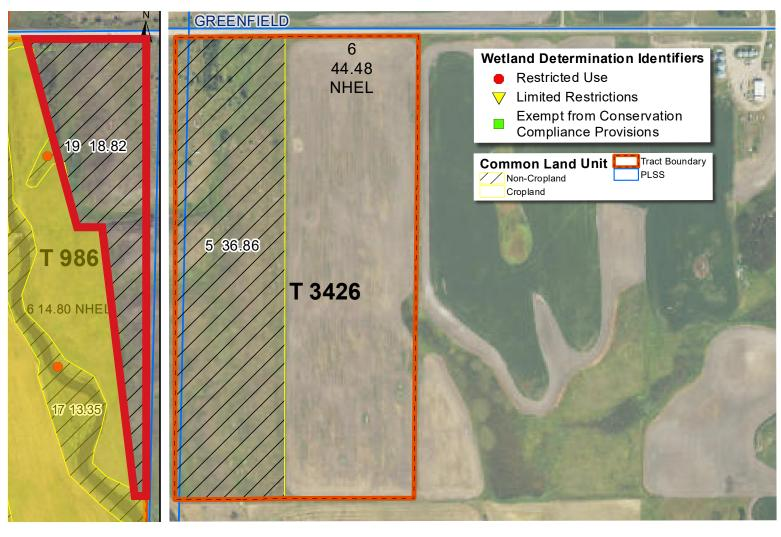
Taxes (2023): \$759.53

NO US Fish & Wildlife Easement



\*Lines are approximate





Tract Number : 3426

Description: W1/2 NW (27) 144-59FSA Physical Location: NORTH DAKOTA/GRIGGSANSI Physical Location: NORTH DAKOTA/GRIGGS

BIA Unit Range Number :

HEL Status : NHEL: No agricultural commodity planted on undetermined fields

Wetland Status : Tract contains a wetland or farmed wetland

WL Violations : None

Owners : NADINE M NELSON FAMILY TRUST

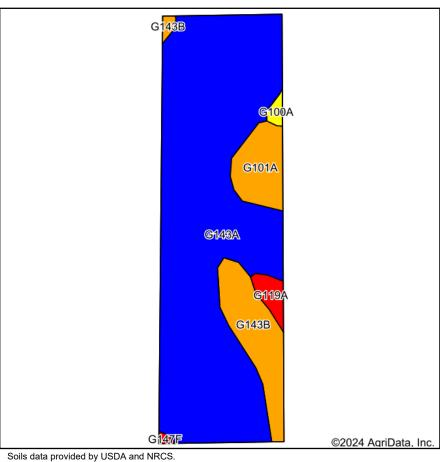
Other Producers : None

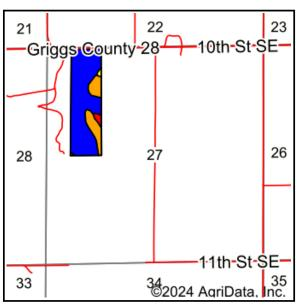
**Recon ID** : 38-039-2017-36

Tract Land Data							
Farm Land	Cropland	DCP Cropland	WBP	EWP	WRP	GRP	Sugarcane
81.34	44.48	44.48	0.00	0.00	0.00	0.00	0.0
State Conservation	Other Conservation	Effective DCP Cropland	Double Cropped	CRP	MPL	DCP Ag. Rel Activity	SOD
0.00	0.00	44.48	0.00	0.00	0.00	0.00	0.00

Crop Name Base Acres CCC-505 CRP Reduction Acres PLC Yield
--







Area Syı	Area Symbol: ND039, Soil Area Version: 28							
Code	Soil Description	Acres	Percent of field	PI Legend	Non-Irr Class *c	Productivity Index		
G143A	Barnes-Svea loams, 0 to 3 percent slopes	35.16	79.0%		llc	85		
G143B	Barnes-Svea loams, 3 to 6 percent slopes	4.95	11.1%		lle	75		
G101A	Hamerly-Wyard loams, 0 to 3 percent slopes	3.09	6.9%		lle	77		
G119A	Vallers-Hamerly loams, saline, 0 to 3 percent slopes	0.86	1.9%		IVw	45		
G100A	Hamerly-Tonka complex, 0 to 3 percent slopes	0.31	0.7%		lle	64		
G147F	Buse-Barnes-Darnen loams, 9 to 35 percent slopes	0.11	0.2%		VIIe	33		
Weighted Average					2.05	82.3		

<sup>\*</sup>c: Using Capabilities Class Dominant Condition Aggregation Method

#### 2023 GRIGGS COUNTY REAL ESTATE TAX STATEMENT

Parcel Number

Jurisdiction 06-000-01057-000 GREENFIELD TOWNSHIP Statement No: 1,120

#### Physical Location

Blk: Sec: 27 Twp: 144 Rng: 59

Plus:Special assessments

752.42

Addition: NO ADDITION

752.42 Acres: 80.00 Total tax due Less: 5% discount,

2023 TAX BREAKDOWN

Statement Name

37.62

KANKELFRITZ, TODD L - TR

if paid by Feb.15,2024 Amount due by Feb.15,2024

Net consolidated tax

714.80

Legal Description

W1/2 OF NW1/4 27-144-59 A-80.00 (VAC/UL)

Or pay in 2 installments(with no discount) Payment 1:Pay by Mar.1st 376.21 Payment 2:Pay by Oct.15th 376.21

<pre>Legislative tax relief (3-year comparison):</pre>	2021	2022	2023	Special assessments: SPC# AMOUNT DESCRIPTION
Legislative tax relief _	582.52	537.96	623.84	TRICONT BESCRIFTION
Tax distribution				
(3-year comparison):	2021	2022	2023	
True and full value	83,654	79,472	86,624	
Taxable value Less: Homestead credit	4,183	3,974	4,331	
Disabled Veteran credit				
Net taxable value->	4,183	3,974	4,331	
Total mill levy	194.49	193.72	173.73	
Taxes By District(in doll	lars):			NOTE:
COUNTY	317.21	294.84	297.02	
TOWNSHIP	50.61	46.93	40.84	
SCHOOL-consolidated	422.27	403.80	391.35	
AMBULANCE	4.18	3.97	4.33	
STATE	4.18	3.97	4.33	
LIBRARY	15.10	16.33	14.55	
Consolidated tax	813.55	769.84	752.42	FOR ASSISTANCE, CONTACT: GRIGGS COUNTY TREASURER P O BOX 340 COOPERSTOWN ND 58425-0340 701-797-2411
Net effective tax rate>	.97%	.96%	.86%	WWW.GRIGGSCOUNTYND.GOV

#### 2023 GRIGGS COUNTY REAL ESTATE TAX STATEMENT

Parcel Number Jurisdiction Parcel Number Jurisdiction
06-0000-01064-000 GREENFIELD TOWNSHIP

2023 TAX BREAKDOWN

Statement No: 1,127

47.08

Physical	Location

Blk: Sec: 28 Twp: 144 Rng: 59 Plus: Special assessments Addition: NO ADDITION

Acres: 19.36 Total tax due

47.08

Less: 5% discount,

Net consolidated tax

Amount due by Feb.15,2024

if paid by Feb.15,2024 2.35

Statement Name

SIMMONS, ROY A & KAREN J

Legal Description

19.26 ACRES IN  $\overline{\text{E1/2}}$  OF  $\overline{\text{E1/2}}$  OF  $\overline{\text{NE1/4}}$  AND .10 ACRE IN NE CORNER OF SE1/4 28-144-59 A-19.36

Or pay in 2 installments(with no discount) Payment 1:Pay by Mar.1st 23.54 Payment 2:Pay by Oct.15th 23.54 Payment 2:Pay by Oct.15th

Legislative tax relief (3-year comparison):	2021	2022	2023	Special assessments: SPC# AMOUNT DESCRIPTION
Legislative tax relief	25.48	26.26	39.03	
Tax distribution (3-year comparison): True and full value Taxable value Less: Homestead credit	<b>2021</b> 3,652 183	<b>2022</b> 3,872 194	<b>2023</b> 5,421 271	
Disabled Veteran credit Net taxable value->	183	194	271	
Total mill levy	194.49	193.72	<u>173.73</u>	
Taxes By District(in dolla	ars):			NOTE:
COUNTY TOWNSHIP SCHOOL-consolidated AMBULANCE STATE LIBRARY	13.89 2.21 18.47 .18 .18	14.40 2.29 19.71 .19 .19	18.58 2.56 24.49 .27 .27 .91	
Consolidated tax  Net effective tax rate>	35.59	37.58	47.08	FOR ASSISTANCE, CONTACT: GRIGGS COUNTY TREASURER P O BOX 340 COOPERSTOWN ND 58425-0340 701-797-2411 WWW.GRIGGSCOUNTYND.GOV









#### П

SteffesGroup.com

## Earnest Money Receipt & Purchase Agreement

Re	ceived of					
Wh	ose address is					
22	# the sum of in the form of	as earnest money				
	d in part payment of the purchase of real estate sold by Auction and described as follows:	us carriest money				
	is property the undersigned has this day sold to the BUYER for the sum of					
	rnest money hereinafter receipted for					
1.	Said deposit to be placed in the Steffes Group, Inc. Trust Account until closing, BUYERS default, or otherwise as agreed in writing by BUYER BUYER acknowledges purchase of the real estate subject to Terms and Conditions of this contract, subject to the Terms and Conditions of the agrees to close as provided herein and therein. BUYER acknowledges and agrees that the amount of deposit is reasonable; that the parties he deposit approximating SELLER'S damages upon BUYERS breach; that SELLER'S actual damages upon BUYER'S breach may be difficult or that failure to close as provided in the above referenced documents will result in forfeiture of the deposit as liquidated damages; and that sur addition to SELLER'S other remedies.	ne Buyer's Prospectus, and nave endeavored to fix a impossible to ascertain;				
2.	Prior to closing, SELLER at SELLER'S expense and election shall furnish to Buyer either (i) an abstract of title updated to a current date, or (commitment ("Title Commitment") for issuance to Buyer of an ALTA Owner's Policy of Title Insurance ("Title Policy") in the amount of the pure Seller elects to furnish a Title Commitment, Seller shall pay for 50% of the cost of the premium for the Title Policy, and Buyer shall pay for 50% for the Title Policy (and Buyer shall pay for 100% of the costs of any endorsements requested by Buyer, any costs related to extended coveral lender's policy and endorsements). Zoning ordinances, building and use restrictions, reservations in federal and state patents and deeds, exand public roads shall not be deemed objectionable encumbrances or title defects.	rchase price. In the event % of the cost of the premium age, and the costs of any				
3.	If the SELLER'S title is not insurable or free of defects and cannot be made so within sixty (60) days after notice containing a written statement of defects is delivered to SELLER, then said earnest money shall be refunded and all rights of the BUYER terminated, except that BUYER may waive defects and elect to purchase. However, if sa sale is approved by the SELLER and the SELLER'S title is marketable and the buyer for any reason fails, neglects, or refuses to complete purchase, and to make paymer promptly as above set forth, then the SELLER shall be paid the earnest money so held in escrow as liquidated damages for such failure to consummate the purchase. Payment shall not constitute an election of remedies or prejudice SELLER'S rights to pursue any and all other remedies against BUYER, included, but not limited to specific performance. Time is of the essence for all covenants and conditions in this entire agreement.					
4.	Neither the SELLER nor SELLER'S AGENT make any representation of warranty whatsoever concerning the amount of real estate taxes or spall be assessed against the property subsequent to the date of purchase.	pecial assessments, which				
5.	Minnesota Taxes: SELLER agrees to pay of the real estate taxes and installment of special assessments due and pay of the real state taxes and installments and special assessments due a of the real state taxes and installments and special assessments due a SELLER warrants taxes for are Homestead, Non-Homestead. SELLER	nd payable in				
	State Deed Tax.	t agroot to pay the minimood.				
6.	North Dakota Taxes:					
7.	South Dakota Taxes:					
8.	The property is to be conveyed by deed, free and clear of all encumbrances except special assessments, existing ter reservations and restrictions of record.	iancies, easements,				
9.	Closing of the sale is to be on or beforeclosing.	Possession will be at				
10.	This property is sold AS IS, WHERE IS, WITH ALL FAULTS. BUYER is responsible for inspection of the property prior to purchase for condition to water quality, seepage, septic and sewer operation and condition, radon gas, asbestos, presence of lead based paint, and any and all structure conditions that may affect the usability or value of the property.					
11.	The contract, together with the Terms and Conditions of the Buyer's Prospectus, contain the entire agreement and neither party has relied up representations, agreements, or understanding not set forth herein, whether made by agent or party hereto. This contract shall control with reconflict with or are inconsistent with the Buyer's Prospectus or any announcements made at auction.					
12.	Other conditions: Subject to easements, reservations and restrictions of record, existing tenancies, public roads and matters that a survey magent DO NOT MAKE ANY REPRESENTATIONS OR ANY WARRANTIES AS TO MINERAL RIGHTS, TOTAL ACREAGE, TILLABLE ACREAGE OF					
13.	Any other conditions:					
14.	Steffes Group, Inc. stipulates they represent the SELLER in this transaction.					
Bu	yer: Seller:					
	Seller's Printed Name & Address:					
Ste	effes Group, Inc.					

Date: \_\_



SteffesGroup.com | 701.237.9173 | 2000 Main Avenue East, West Fargo, ND 58078