WRIGHT COUNTY
MINNESOTA

OPENS: WEDNESDAY, APRIL 19

CLOSES: WEDNESDAY, APRIL 26 | 1PM CDI 2023

Home & Hobby Farm

INSPECTION DATE: TUESDAY, APRIL 11 FROM 4-6PM



STEFFES

friends and family, and join us for this exciting online auction event.

From Winsted, MN, 1.0 mile north on 6th St. N, 2.4 west on Common St. W. Home is on the north side of the road. 10392 Common St. SW, Winsted, MN 55395

Steffes Group, Inc. | 23579 MN Hwy 22 South, Litchfield, MN 55355 | 320.693.9371 | SteffesGroup.com

Contact Eric Gabrielson, 701.238.2570 at Steffes Group, 320.693.9371

The Terms and Conditions of Sale are set forth upon this page in this Buyer's Prospectus and the Earnest Money Receipt and Purchase Agreement (the "Purchase Agreement"). The information set forth is believed to be accurate. However, the owner of the properties and Steffes Group make no warranties or guaranties expressed or implied. Information contained in this document was collected from sources deemed to be reliable and is true and correct to the best of the writer's knowledge. Auctioneers and owners will not be held responsible for advertising discrepancies or inaccuracies.

All announcements on auction day take precedence over previously advertised information.



Prospective buyers are advised to consult with an attorney of their choice with respect to the purchase of any real property including but not limited to, seeking legal advice from their own attorney regarding disclosures and disclaimers set forth below.

SPECIFIC TERMS FOR ONLINE ONLY AUCTION

Steffes Group along with their employees are seller's agents and are licensed in the state where the property is located. We strongly recommend buyers secure buyer representation, at their expense, in all real estate transactions.

Bid placed within the last 4 minutes of the auction will extend the auction an additional 4 minutes. Bid extensions continue and auction does not end until there are no bids for 4 minutes.

The sale of this property IS NOT contingent on the bidder securing financing.

The auction begins on Wednesday, April 19 and will end at 1PM on Wednesday, April 26. All bidders must register with SteffesGroup.com as an online bidder to participate in the auction.

All bidders must register their name, address and telephone number in order for your bidding number to be approved.

The successful bidder will be required to sign an Earnest Money Receipt and Purchase Agreement at the close of the real estate auction. A total deposit of 10% of the contract sale price will be required. Those funds will be placed in a Real Estate Trust Account as good faith money until closing.

Purchasers who are unable to close because of insufficient funds will be in default and the deposit money will be forfeited.

The contract signing will take place at Steffes Group, 23579 MN Hwy 22 S, Litchfield, MN 55355

If the winning bidder is unable to come to the Steffes office for signing of the contract, arrangements will be made to DocuSign, email or fax a copy of the contract for signature. The buyer would fax the signed copy back to 320-693-9373 or send a scanned copy by email.

CLOSING & BALANCE

Balance of the purchase price must be paid in full at closing on or before: Friday, May 26, 2023

Closing will take place at a professional closing company agreeable to both buyer and seller.

 Seller will provide up-to-date abstract(s) or owner's policy at their expense and will convey property by a Warranty Deed.

- 2023 Taxes: Prorated to close
- Closing Agent Fee will be shared equally between Buyer and Seller.
- The auction sale is for registered bidders and their guests. All bidding is open to the public and the property is offered for sale to qualified purchasers without regard to sex, race, color, religion, natural origin or handicap.
- THIS IS A 5% BUYER'S PREMIUM AUCTION. FIVE PERCENT WILL BE ADDED TO THE FINAL BID TO ARRIVE AT THE CONTRACT SALE PRICE.
- Please note the bidding will not close and property will not be sold until everyone has had the opportunity to make his or her highest and best bid.
- THE PROPERTY WILL BE SOLD AS IS WITH NO WARRANTIES EXPRESSED OR IMPLIED.
- THE PROPERTY WILL BE SOLD UPON SELLER CONFIRMATION.

PROPERTY SOLD WITHOUT WARRANTY

All dimensions and descriptions are approximations only based upon the best information available and are subject to possible variation. Sketches may not be drawn to scale and photographs may not depict the current condition of the property. Bidders should inspect the property and review all the pertinent documents and information available, as each bidder is responsible for evaluation of the property and shall not rely upon the Seller, Broker or Auctioneer, their Employees or Agents. The property will be sold AS IS and without any warranties or representations, expressed or implied.

SUCCESSFUL BIDDER

The successful bidder of the property shall be determined by competitive bidding. Should any dispute arise between bidders, the auctioneer shall have the right to make the final decision either to determine the successful bidder or to re-offer the property that is in dispute. The auction will be recorded and the auctioneer's records shall be conclusive in all respects.

SELLER'S PERFORMANCE

The Seller has agreed to the terms of the sale as published. However, the Broker and Auctioneer make no warranties or guarantees as to the Seller's performance.

AGENCY DISCLOSURE Steffes Group, Inc. is representing the

POSSESSION

Seller.

Possession will be at closing.

MINERAL RIGHTS

All mineral rights, if any, held by Seller will be transferred upon closing. However, the Seller does not warrant the amount or adequacy of the mineral rights.

ENVIRONMENTAL DISCLAIMER

The Seller, Broker and Auctioneers do not warrant with respect to the existence or nonexistence of any pollutants, contaminants or hazardous waste prohibited by federal, state or local law. Buyer is responsible for inspection of the property prior to purchase for conditions including but not limited to water quality, and environmental conditions that may affect the usability or value of the property. No warranties are made as to the existence or nonexistence of water wells on the property, or the condition of any well.

EASEMENTS AND SURVEY

The property to be sold is subject to any restrictive covenants or easements of record and any results that an accurate survey may show.

BIDDING PROCEDURE

As a buyer you have two objectives to accomplish:

- 1. Purchasing the property.
- 2. Purchasing the property at a price vou can afford.

HOW IS THIS ACCOMPLISHED?

- Estimate comparative value.
- Experienced buyers always decide what to pay before the bidding begins.
- 3. Inspect the property carefully.
- 4. Compare with other properties available in the area.
- Check the selling price of previously sold properties.
- Discuss your buying plans with a lender. Have your financing arrangements made in advance.
- 7. This sale is not subject to financing.

AVOID OVER OR UNDER BIDDING

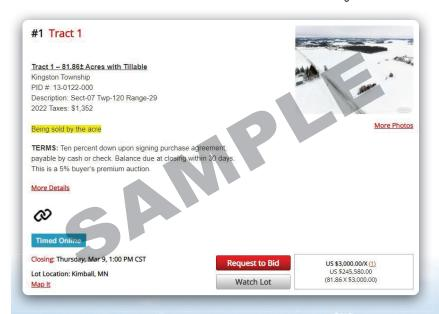
- Always bid on a property toward a price.
- · Establish that price before the bidding

begins. By doing this you will avoid getting caught up in the auction excitement and pay a price that is too high for the market or one that you cannot afford. It will also make you confident to bid to your established fair market value. Many bidders who do not plan ahead end up with regrets after the auction because they were too nervous or uncertain about their judgment to bid.

THE BIDDING STRATEGY

- Research and know the value of the property.
- Have your financing arranged before the auction.
- Establish your highest and best bid before the bidding begins.
- Make your bids promptly to force other bidders up or out without delay.

TIMED ONLINE BIDDING PROCESS Please note the bidding will not close until there has been no bidding activity for a period of 4 minutes. This is accomplished through the bid extension feature of our website. Bids placed within the last 4 minutes of the auction will extend the auction an additional 4 minutes. Bid extensions continue and the auction does not end until there are no bids for 4 minutes. Our goal is to realize the highest return to the seller, and satisfy all interested parties.



THIS IS AN AUCTION! TO THE HIGHEST BIDDER.

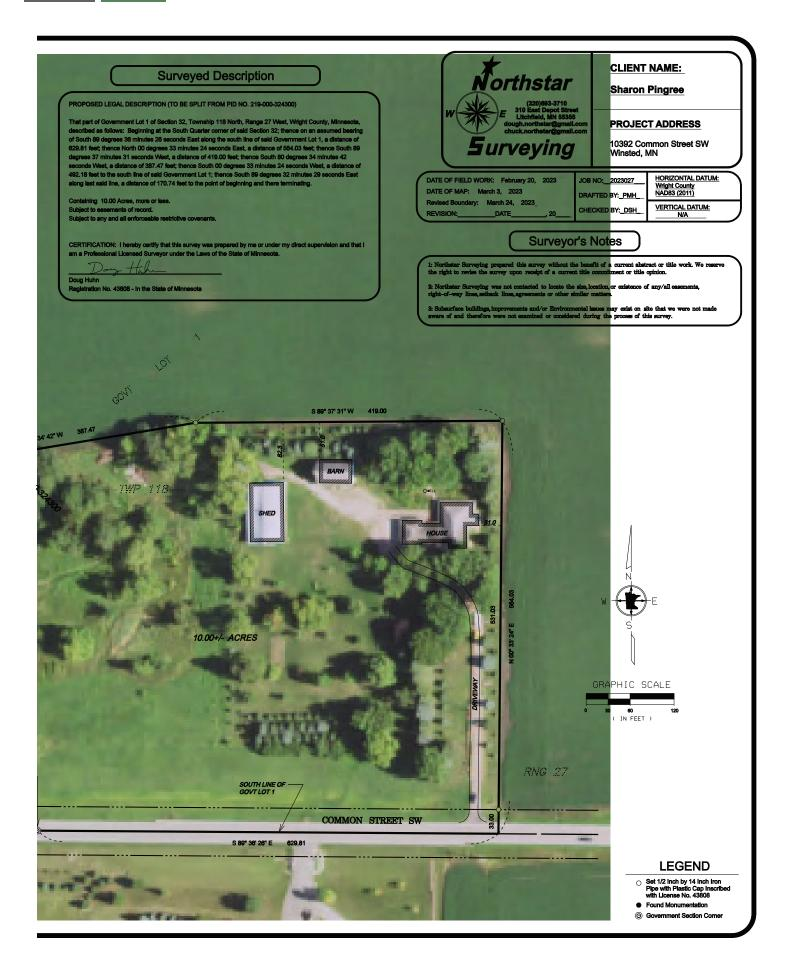
The bidding will not close and property will not be sold until everyone has had the opportunity to make his or her highest and best bid. PLEASE NOTE THIS IS A SAMPLE FOR THE TIMED ONLINE BIDDING PLATFORM AND DOES NOT REPRESENT THIS AUCTION SALE!

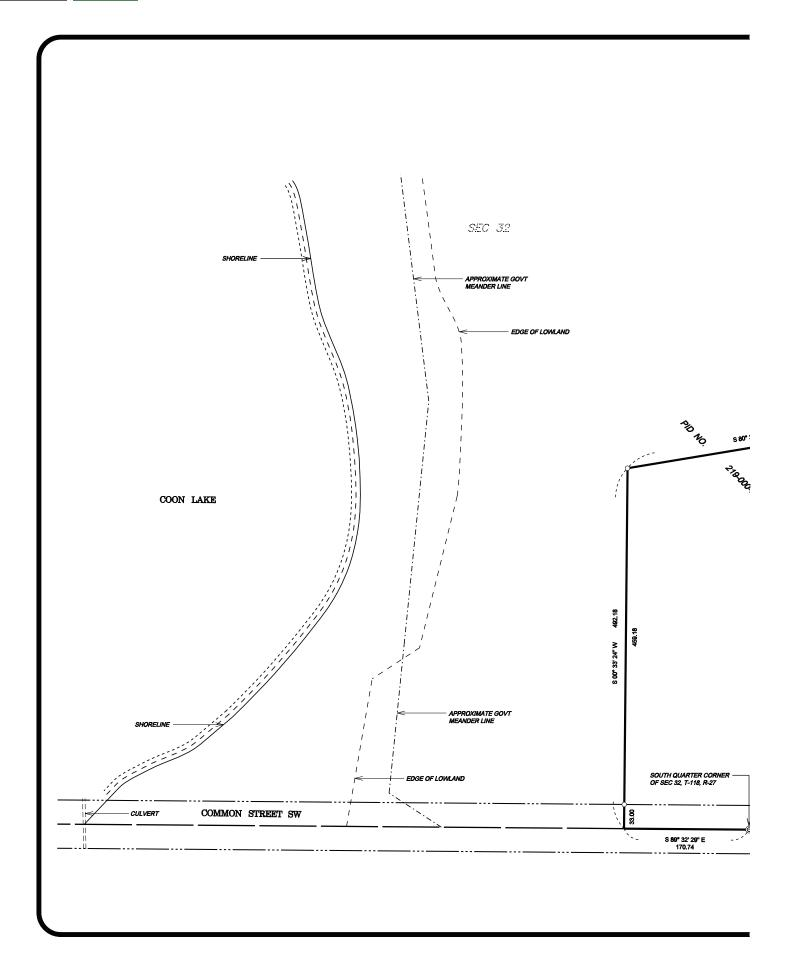


Lots with this symbol are linked together throughout the entire auction and will close together.

APRIL 2023						
S	M	T	W	TH	F	S
						1
2	3	4	5	6	7	8
9	10	11	12	13	14	15
16	17	18	<i>Opens</i> 19	20	21	22
23	24	25	Closes 26	27	28	29
30						







Surveyed Description

PROPOSED LEGAL DESCRIPTION (TO BE SPLIT FROM PID NO. 219-000-324300)

That part of Government Lot 1 of Section 32, Township 118 North, Range 27 West, Wright County, Minnesota, cribed as follows: Beginning at the South Quarter comer of said Section 32; thence on an assumed bearing osscribed as indices, beginning at the south Quarter Corner of said Section 3.2, inclined the air assumed bearing of South 89 degrees 38 minutes 28 seconds East along the south line of said Government Lot 1, a distance of 629.81 feet; thence North 00 degrees 33 minutes 24 seconds East, a distance of 564.03 feet; thence South 89 degrees 37 minutes 31 seconds West, a distance of 419.00 feet; thence South 80 degrees 34 minutes 42 seconds West, a distance of 492.18 feet to the south line of said Government Lot 1; thence South 89 degrees 32 minutes 29 seconds East along last said line, a distance of 170.74 feet to the point of beginning and there terminating.

Containing 10.00 Acres, more or less.

Subject to easements of record.

Subject to any and all enforceable restrictive covenants,

CERTIFICATION: I hereby certify that this survey was prepared by me or under my direct supervision and that I am a Professional Licensed Surveyor under the Laws of the State of Minnesota.

Doug Huhn

Registration No. 43808 - In the State of Minnesota



CLIENT NAME:

Sharon Pingree

PROJECT ADDRESS

10392 Common Street SW Winsted, MN

DATE OF FIELD WORK: February 20, 2023

DATE OF MAP: March 3, 2023

Revised Boundary: March 24, 2023

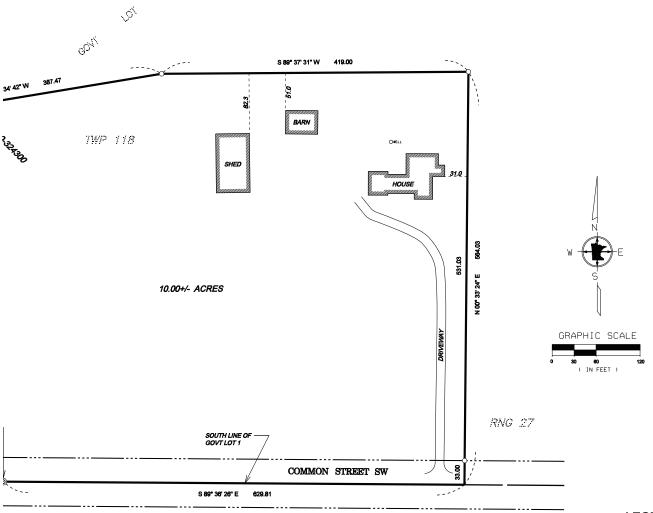
DRAFTED BY: PMH_ CHECKED BY:_DSH_ HORIZONTAL DATUM: Wright County NAD83 (2011)

VERTICAL DATUM: N/A

Surveyor's Notes

orthstar Surveying prepared this survey without the benefit of a current alright to revise the survey upon receipt of a current title commitment or tit

3: Subsurface buildings, improvements and/or Environmental issues may exist on site that we aware of and therefore were not examined or considered during the process of this survey.



LEGEND

- O Set 1/2 Inch by 14 Inch Iron Pipe with Plastic Cap Inscribed with License No. 43808
- Found Monumentation
- Government Section Corner

Wright County, MN – 10± Acres

Victor Township

PID #: 219-000-324300 (That part of, new legal & PID# to be assigned) Description: Sect-32 Twp-118 Range-027 2022 Taxes: \$4,856 (For entire land. New tax amount TBD) Howard Lake Waverly Winsted Public School District #2687



*Lines are Approximate









HOME

- Built 1974
- (3) Bedroom
- (3) Bathroom
- Kitchen, all appliances included
- Laundry/mud room, all appliances included
- Living room
- 2009 addition, in-floor heat, master bedroom, bathroom, and closet
- Cedar closet in one bedroom
- Built-in wet bar
- Hot tub included
- Fireplaces in kitchen, living room, master bedroom and basement
- Exposed beams throughout house
- Electric heat
- Unfinished basement
- Attached 2-car garage, finished, heated and insulated
- Cedar shingles

POLE BARN

- 45'x80', 12' walls
- 12' overhead door
- 12'x6" sliding door
- (1) Walk-in door

BARN / SHOP

- 32'x44', 9' tall
- 9'6"sliding door













WRIGHT COUNTY TAXPAYER SERVICES

3650 BRADDOCK AVE N.E. STE 1400 BUFFALO, MN 55313-3666 763-682-7573 or 763-682-7574 www.co.wright.mn.us

We are moving early 2022!

Property ID#: R219-000-324300

Taxpayer ID Number: BERT HERTZOG & 222087 SHARON PINGREE 10392 COMMON ST SW WINSTED MN 55395

TAX STATEMENT

2021 Values for Taxes Payable in

2022

2,428.00

2,428.00

4,856.00

	VALUES & CLASSIFICAT	ON Sent in Mai	rch 2021
	Taxes Payable Year:	2021	2022
	Estimated Market Value:	665,600	670,000
Step	Homestead Exclusion:	4,600	4,300
	Taxable Market Value:	647,800	652,500
1	New Improvements:		
	Expired Exclusions:		
	Property Classification:	AG HMSTD	AG HMSTD
	THIS PARCEL HAS DEFERRED GRE		
Step	PROPOSED 1	TAX Sent in No	vember 2021
2	Proposed Tax:		4,682.00
Step	PROPERTY TA	X STATEMENT	

Step

REFUNDS? \$\$\$

You may be eligible for one or even two refunds to reduce your property tax. Read the back of this statement to find out how to apply.

2022

Property Tax Statement

Property Address: 10392 COMMON ST SW

WINSTED MN 55395

Property Description: Sect-32 Twp-118 Range-027 UNPLATTED LAND VICTOR TWP Lot-001 55.89 AC

Special Assessment Breakdown: FIRE DEPT 59510-0 1

Taxes Payable Year	2021	2022
Use this amount on Form M1PR to see if you are eligible for a homestead credit refund. File by August 15. If this box is checked, you owe delinquent taxes and are not eligible. Use these amounts on Form M1PR to see if you are eligible for a special refund.	4,086.00	3,984.00
3. Your property taxes before credits	5,548.33	5,408.82
3. Your property taxes before credits 4. Credits that reduce your property taxes A. Agricultural and rural land credits B. Other credits 5. Property taxes after credits	704.33	712.82
5. Property taxes after credits	4,844.00	4,696.00
6. County	1,987.18	2,001.26
7. City or Town (TOWN OF VICTOR)	995.68	968.63
9. School District (2687) A. Voter approved levies B. Other local levies	1,010.34 850.80	949.42 776.69
7. City or Town (TOWN OF VICTOR) 8. State General Tax 9. School District (2687) A. Voter approved levies B. Other local levies 10. Special Taxing Districts A. B. C. D. 11. Non-school voter approved referenda levies		
11. Non-school voter approved referenda levies 12. Total property tax before special assessments	4,844.00	4,696.00
13. Special Assessments on Your Property See Left for Breakdown of Special Assessments Special Assessment Totals		
Principal \$ 160.00	156.00	160.00
14. YOUR TOTAL PROPERTY TAX AND SPECIAL ASSESSMENTS	5,000.00	4,856.00

First-half Taxes:

Second-half Taxes:

Total Taxes Due in 2022:









SteffesGroup.com

WIRev0418

	DATE:
Received of	
W hoseaddressis	
SS# Phone# t	he sum ofin the form of
	tion and described as follows:
	\$
·	\$\$
·	
acknowledges purchase of the real estate subject to Terms and Conditions of this contra	
 Prior to closing, SELLER at SELLER'S expense and election shall furnish to Buyer eith for an owner's policy of title insurance in the amount of the purchase price. Seller shall pr reservations in federal patents and state deeds, existing tenancies, easements and public 	
SELLER, then said earnest money shall be refunded and all rights of the BUYER term approved by the SELLER and the SELLER'S title is marketable and the buyer for any reast forth, then the SELLER shall be paid the earnest money so held in escrow as liquidated dofremedies or prejudice SELLER'S rights to pursue any and all other remedies against B covenants and conditions in this entire agreement.	
 Neither the SELLER nor SELLER'S AGENT make any representation of warranty whats assessed against the property subsequent to the date of purchase. 	oeverconcerning the amount of real estate taxes or special assessments, which shall be
5. State Taxes: SELLER agrees to payof the r	eal estate taxes and installment of special assessments due and payable inBUYER
agrees to payof the r	
	are Homestead,Non-Homestead. SELLER
agrees to pay the State Deed Tax.	
Other fees and taxes shall be paid as set forth in the attached Buyer's Prospectus, ex	cept as follows:
7. The property is to be conveyed by tenancies, easements, reservations and restrictions of record.	_deed,free and clear of all encum brances except in special assessments, existing
8. Closing of the sale is to be on or before	Possession will be at closing .
quality, seepage, septic and sewer operation and condition, radon gas, as bestos, present	inspection of the property prior to purchase for conditions including but not limited to water ce of lead based paint, and any and all structural or environmental conditions that may if at Buyer's sole cost and expense. Buyer hereby indemnifies Seller for any damage
10. The contract, together with the Terms and Conditions of the Buyer's Prospectus, representations, agreements, or understanding not set forth herein, whether made by conflict with or are inconsistent with the attached Buyer's Prospectus orany a	y agent or party hereto. This contract shall control with respect to any provisions that
11. Other conditions: Subject to easements, reservations and restrictions of record, exis DO NOT MAKE ANY REPRESENTATIONS OR ANY WARRANTIES AS TO MINERAL RIGHT	sting tenancies, public roads and matters that a survey may show. Seller and Seller's agent S,TOTAL ACREAGE, TILLABLE ACREAGE OR BOUNDARY LOCATION.
12. Any other conditions:	
13. Steffes Group, Inc. stipulates they represent the SELLER in this transaction.	
Buyer:	Seller:
	<u> </u>
	-
Steffes Group, Inc.	Seller's Printed Name & Address:
SteffesGroup.com	
Drafted By: Saul Ewing Arnstein & Lehr LLP	WIRe



Wright County, Minnesota

