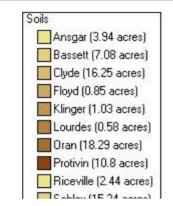
#### Sample No








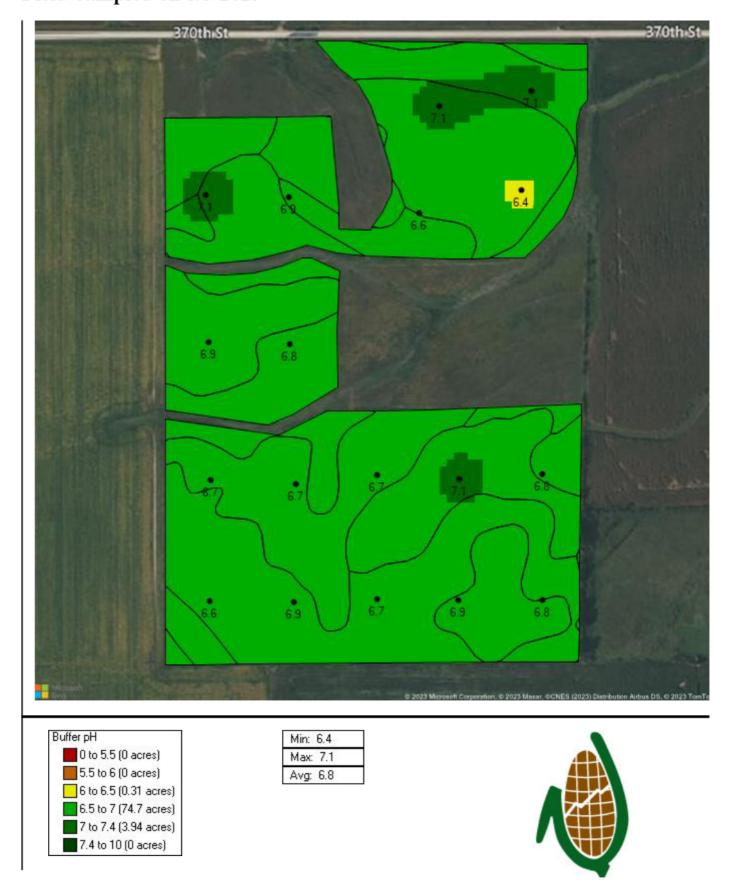






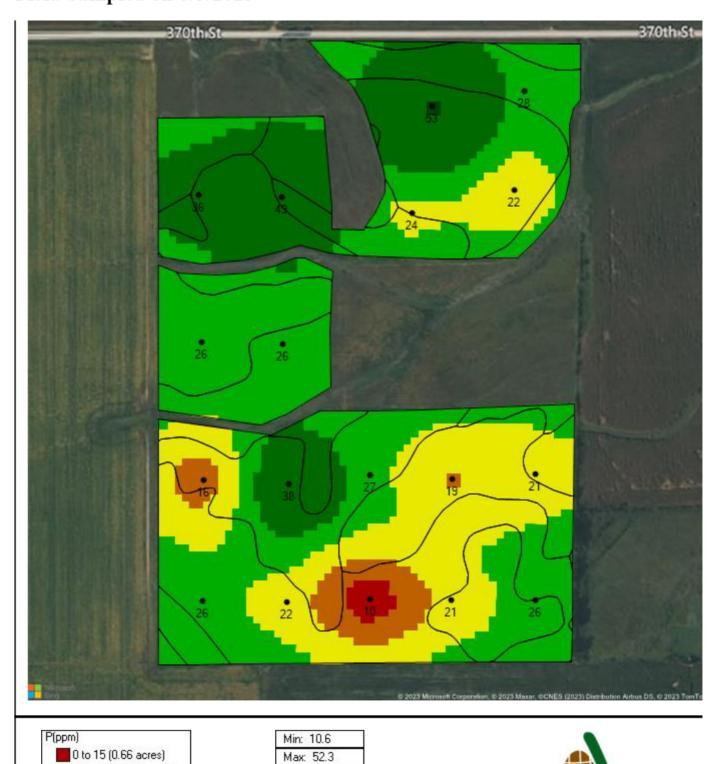


#### Buffer pH



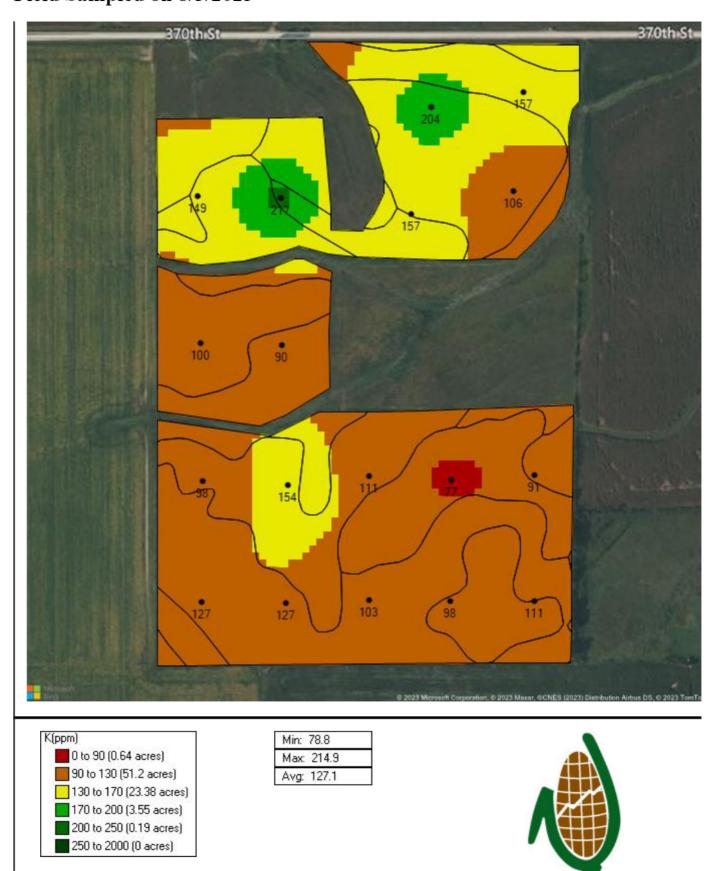
15 to 20 (3.28 acres)

20 to 25 (20.46 acres) 25 to 30 (36.68 acres) 30 to 50 (17.79 acres) 50 to 9999 (0.08 acres) P(ppm)



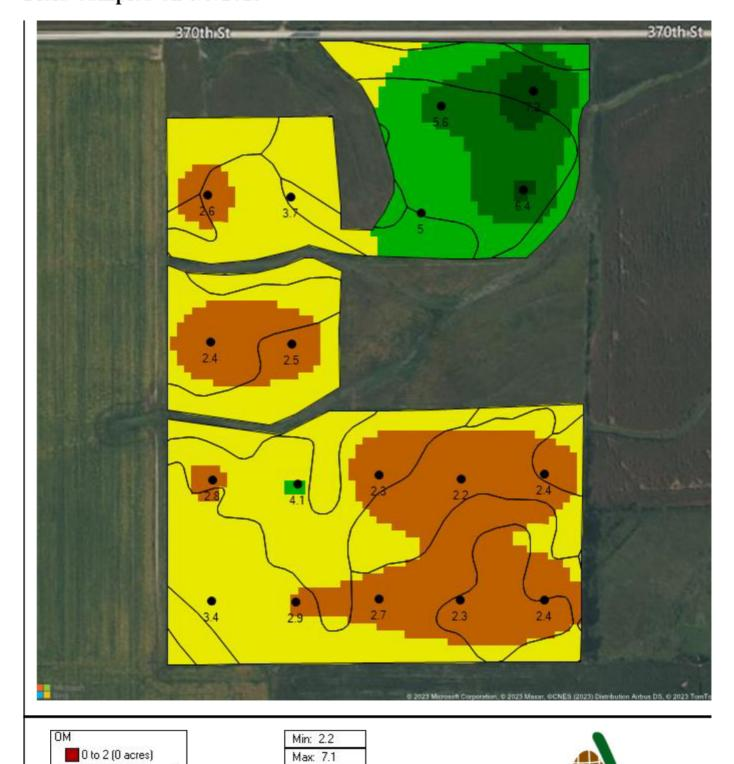
Avg: 27.4

K(ppm)



2 to 3 (22.75 acres)

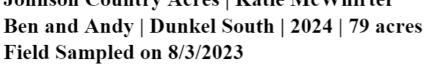
3 to 4 (39.76 acres)
4 to 5 (9.07 acres)
5 to 6 (6.05 acres)
6 to 100 (1.32 acres)

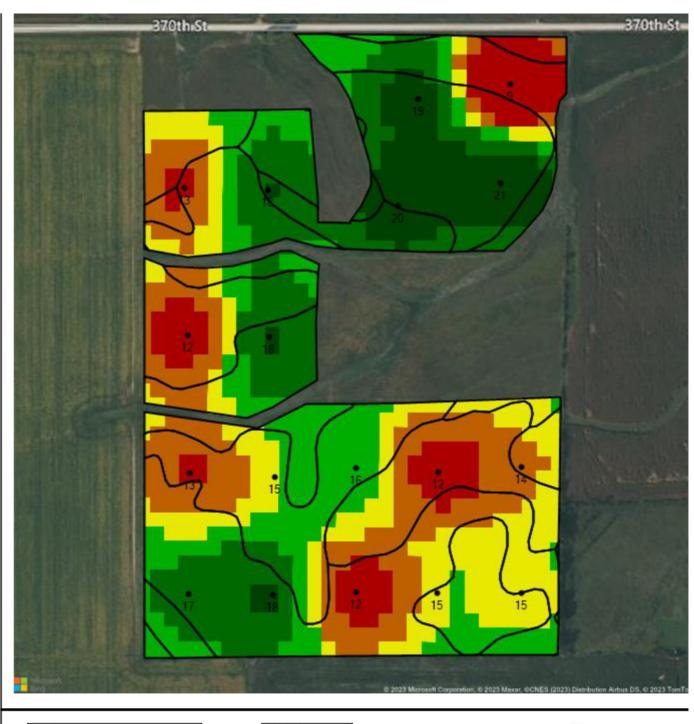


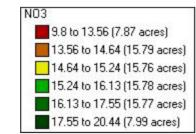
Avg: 3.5

**CEC** 





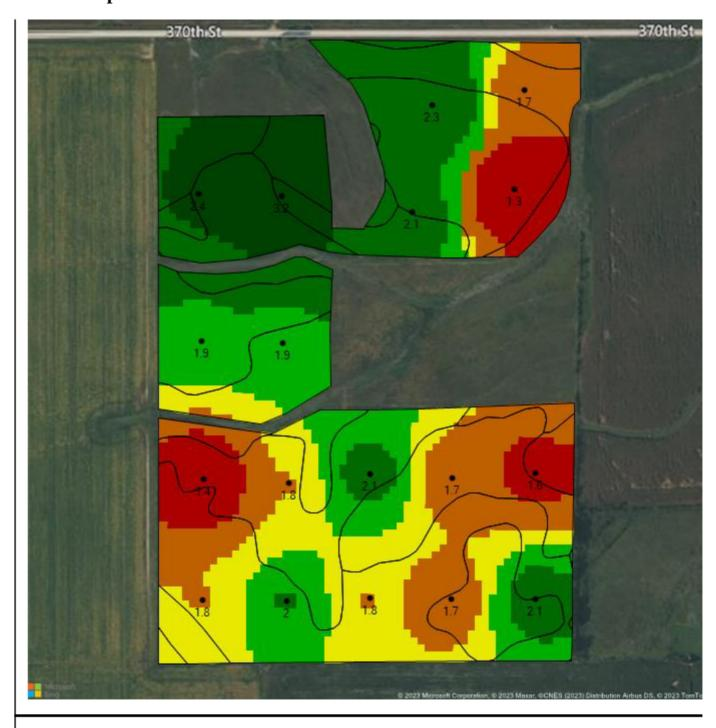


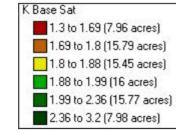


Min: 9.8 Max: 20.4 Avg: 15.4



#### **K** Base Sat

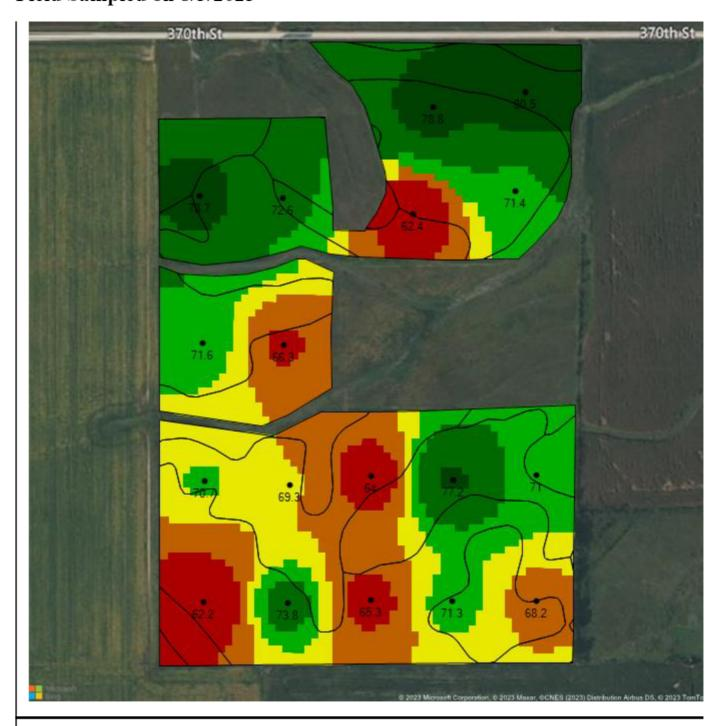


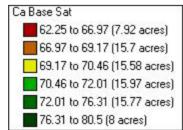


Min: 1.3 Max: 3.2 Avg: 1.9



#### Ca Base Sat



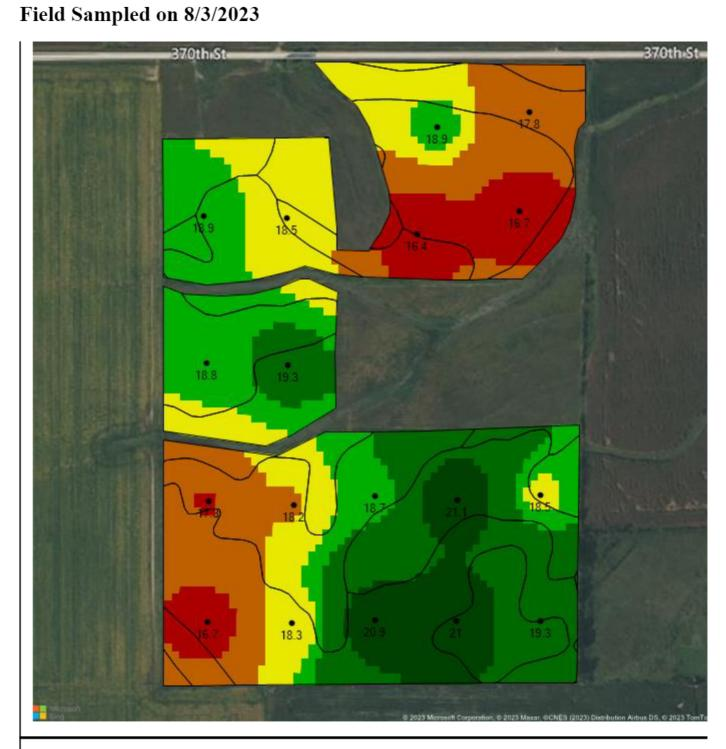



Min: 62.3 Max: 80.5 Avg: 71



# Johnson Country Acres | Katie McWhirter Mg Ben and Andy | Dunkel South | 2024 | 79 acres

Mg Base Sat

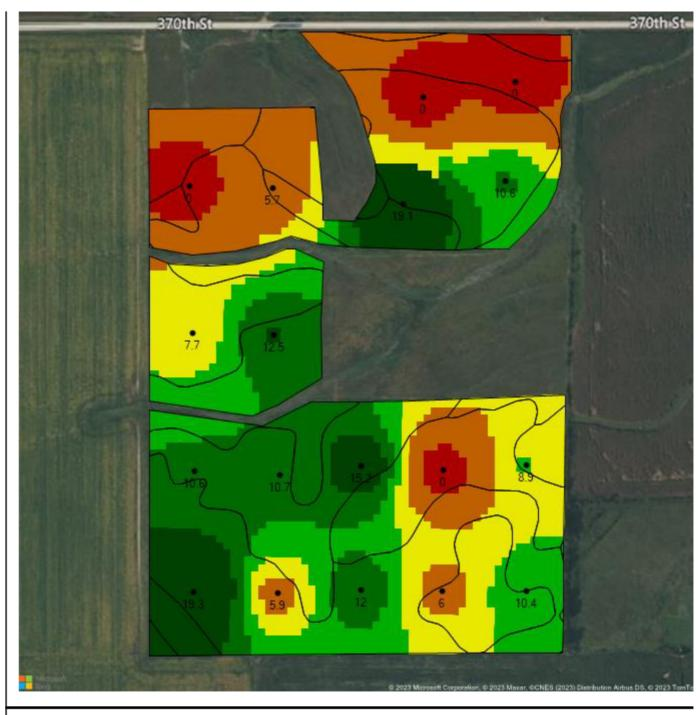





Min:	16.4
Max:	21.1
Avg:	18.6



#### **H** Base Sat

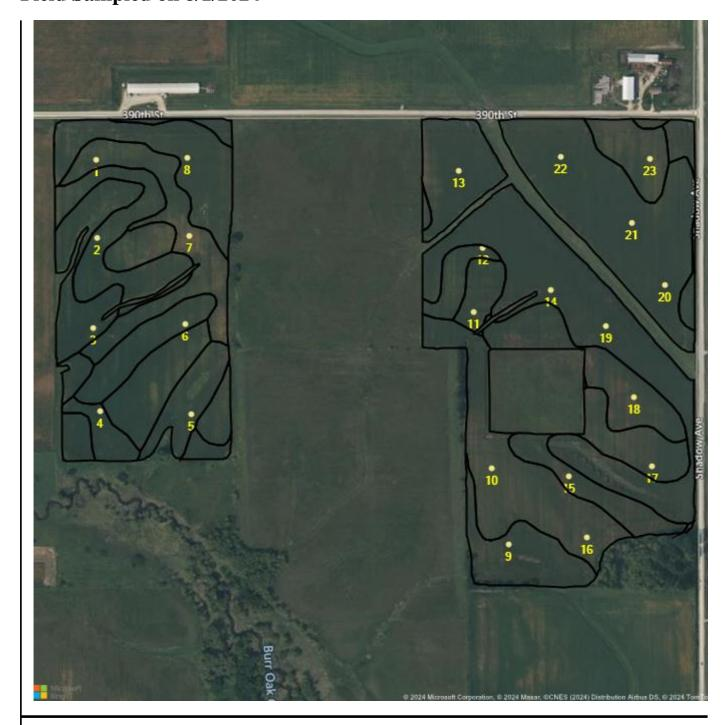




Min: 0
Max: 19.2
Avg: 8.5




#### Sample No






#### **Soils**












Min: 5.7 Max: 6.8 Avg: 6.3



#### **Buffer pH**






Min: 6.5 Max: 7.1 Avg: 6.8



P(ppm)

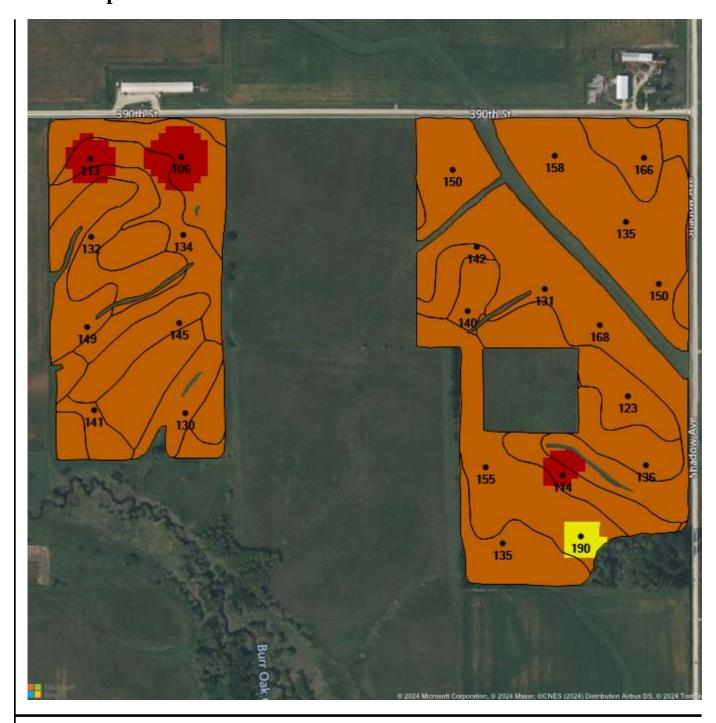





Min: 12.6	-
Max: 38.3	_
Avg: 23.5	_



K(ppm)



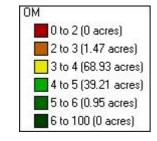


Min:	107.9	
Max	186.9	
Avg:	140.7	



**OM** 



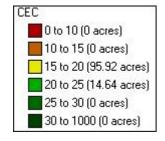


Min: 2.7 Max: 5.6 Avg: 3.9



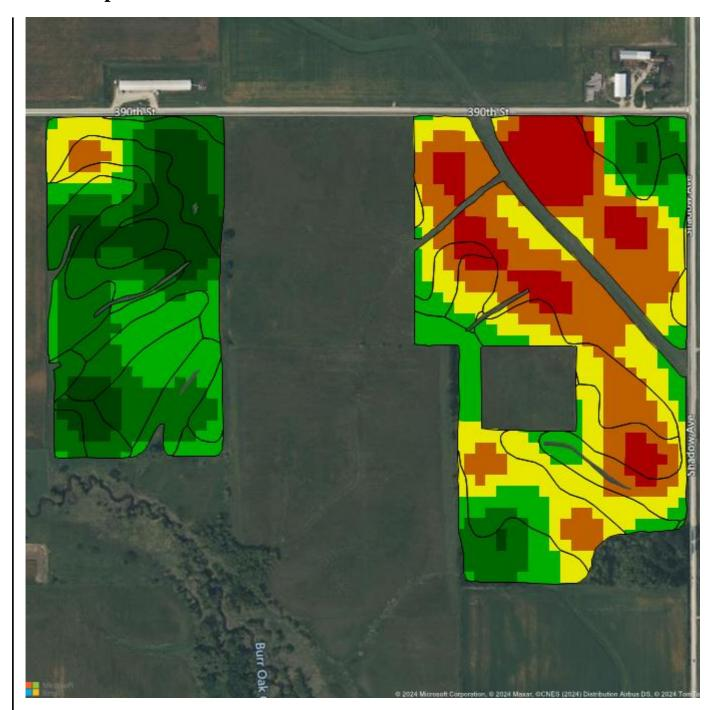
**CEC** 






Min: 15.2 Max: 24 Avg: 18.7



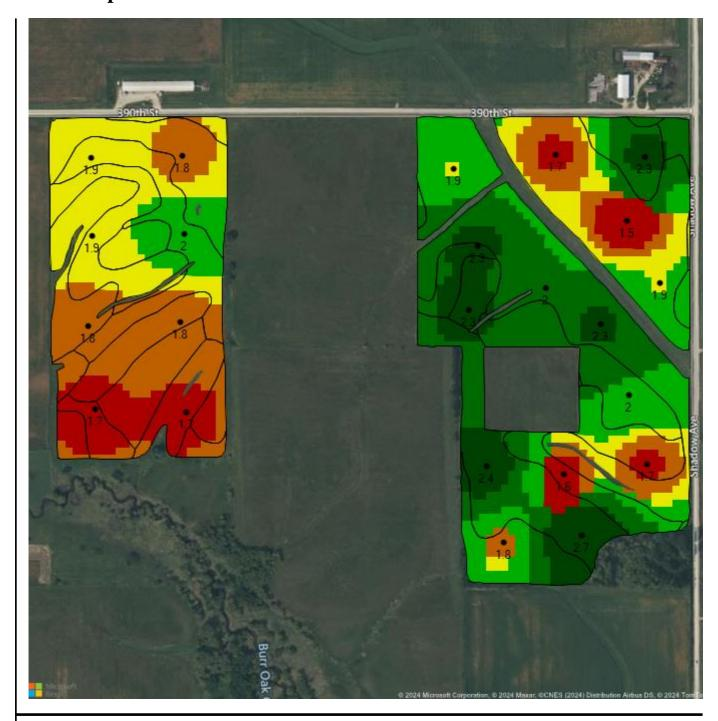


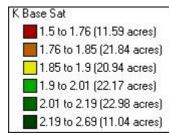


Min:	4.7	
Max:	18.8	
Avg:	11.5	8



#### **K** Base Sat

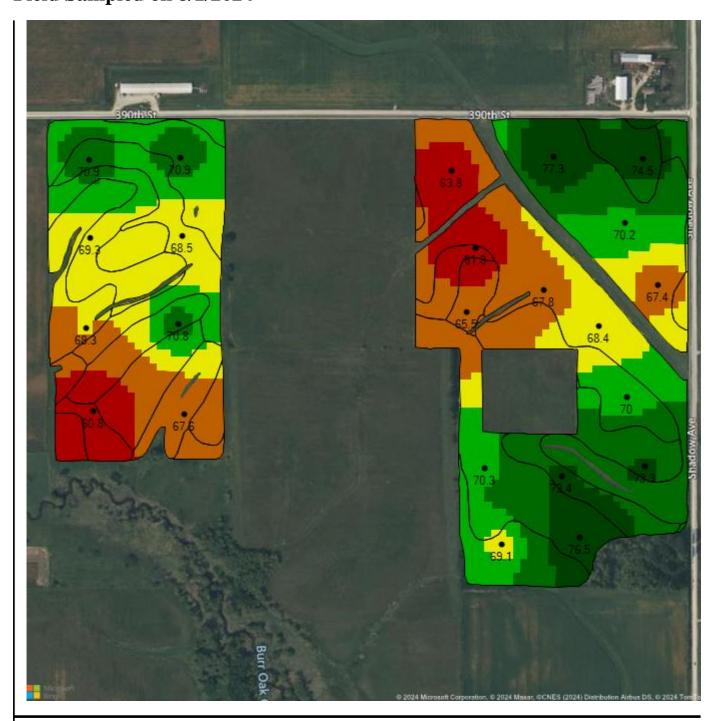





Min: 1.5	
Max: 2.7	
Avg: 1.9	



#### Ca Base Sat



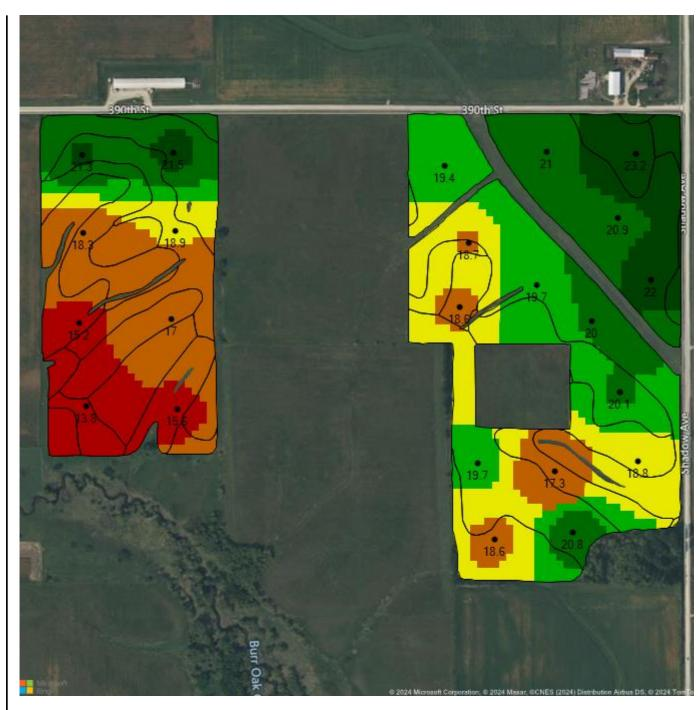



Min:	60.9
Max:	77.2
Avg:	69.3



#### Mg Base Sat

# Johnson Country Acres | Katie McWhirter-PE Ben and Andy | Dunkel North | 2025 | 110.6 acres Field Sampled on 8/1/2024

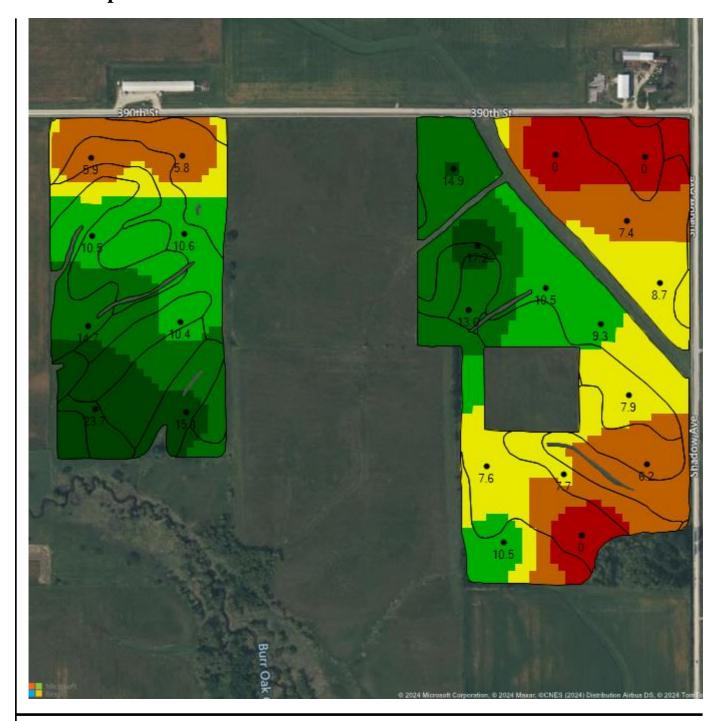





Min:	13.8
Max:	23.2
Avg:	19.1



#### **H** Base Sat





Min: 0.1	
Max: 23.6	
Avg: 9.6	

